Southeastern Wisconsin Regional Planning Commission



Waukesha Area Transit Development Plan

City of Waukesha Transit Commission

July 7, 2022

Waukesha Area Transit Development Plan

Requested by the City of Waukesha and Waukesha County

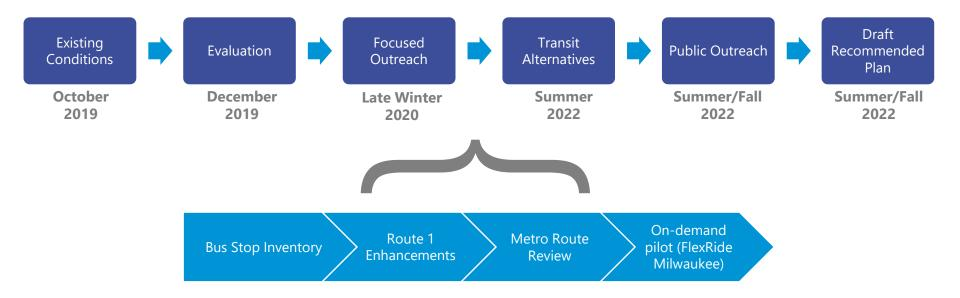
Short-term (5-year) plan

Last Transit Development Plans

- City of Waukesha: 2012
- Waukesha County: 2001
- >Will help the City and County:
 - Respond to changes in development, employment, and demographics
 - Consider new and emerging mobility services
 - Address feedback from transit users, businesses, and higher education



••••• Status of the Transit Development Plan





••••• Waukesha Metro Evaluation Summary

>Overall Waukesha Metro performs very well

- Provides relatively good coverage of activity centers, population, and employment in the City of Waukesha
- Some routes have alignments with numerous turns to accommodate the street grid and hills
- The best performing route segments serve major commercial areas or pass through the Transit Center
- Fulfills the service effectiveness and cost effectiveness performance standards
- Informed potential route adjustments

Focused Outreach





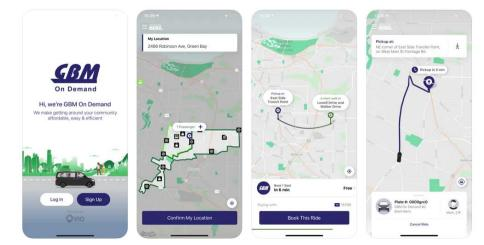
► February – April 2020

- Met with businesses, nonprofits, UWM at Waukesha, and others
- Requested input on transit use, challenges, and ideas for improvement
- Informs potential transit service changes



Transit Trends

- Nationally, transit ridership is about 60% of pre-pandemic levels, but increasing (APTA Ridership Trends)
- National and regional focus on attracting riders, growing new ridership, and new technology
 - Green Bay Metro On-Demand
 - MCTS NEXT
- Gas prices could result in changes to travel behavior – continue to track ridership



Source: Green Bay On-Demand App, Via Transportation, Inc.



Source: Milwaukee Public Transit System, MCTS NEXT logo



Waukesha Metro Route Review

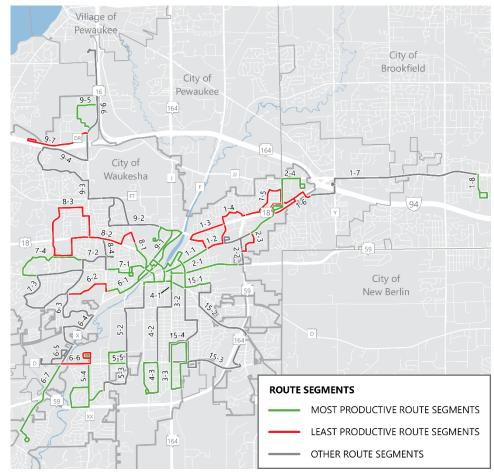
≻Goals:

- Serve travel needs
- Make transit more attractive
- Improve efficiency

Potential Changes:

- Serving core transit riders
- Straightening Route 1 and supplemental changes to nearby routes
- Shortening duration of some routes to 30 minutes

Route Productivity per Trip Over Segments



Source: SEWRPC



Additional Potential Transit Changes

- Transit enhancements along Bluemound Road
 - High-quality stations
 - Pedestrian enhancements
 - Additional exclusive travel lanes
- First/Last-Mile Options
 - Replacing poorly performing routes or segments with on-demand transportation
 - Mobility Hub connections at Brookfield Square and Goerke's Corners
 - Employment transportation
- Bus stop improvements
 - Signage
 - Curb ramps
 - Sidewalks
 - Shelters where needed



Source: Active Transportation Alliance, Silver Line, Grand Rapids, MI



Source: City of Dublin OH, Last Mile Shuttle Service



Next Steps

- Present potential alternatives to Advisory Committee
- Public Involvement to gather input on potential changes
- Prepare 5-year recommended transit service improvement plans for the City of Waukesha and Waukesha County
- The City of Waukesha Common Council and Waukesha County Board of Supervisors may consider implementing some or all of the recommended transit service improvement plans





Thank You

Jennifer Sarnecki | Transportation Planner jsarnecki@sewrpc.org 262.953.3202





