

WIS. ELEC. AND WIS. TEL. EASEMENT DOC. #769247

ARCHITECTURAL SITE PLAN

1" = 50' NOTE: SEE CIVIL PLANS FOR GRADING, DIMENSIONS AND SITE UTILITES

**EXISTING** 

**XPERIENCE** 

SUNSET DRIVE
PUBLIC RIGHT OF WAY-WIDTH VARIES

ROGAN'S

13,008 SF

(DESC AS S88'19'04"W) S88°16'10"W 968.08'

**EXISTING** 

**BUILDING** 

116,175+/- SF

FIN. FLOOR EL = 120.25 DATUM

100.00' PLAN

N88°27'06"E 828.00'

OFF/AISLE by KOHL'S

25,215 SF

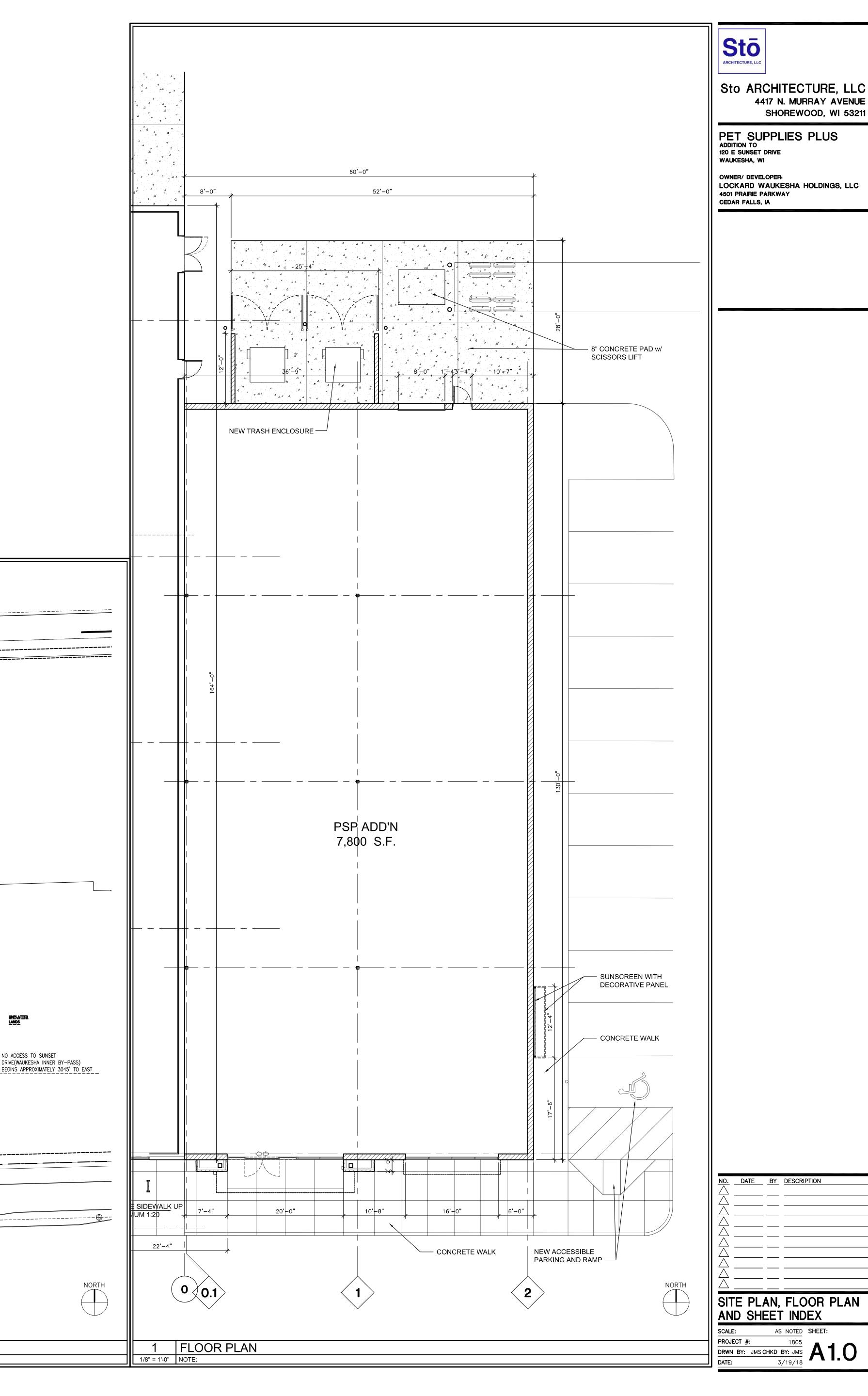
WIS. ELEC. AND WIS. TEL. EASEMENT DOC. #76924

**ADDITION** 

(7,800 SF)

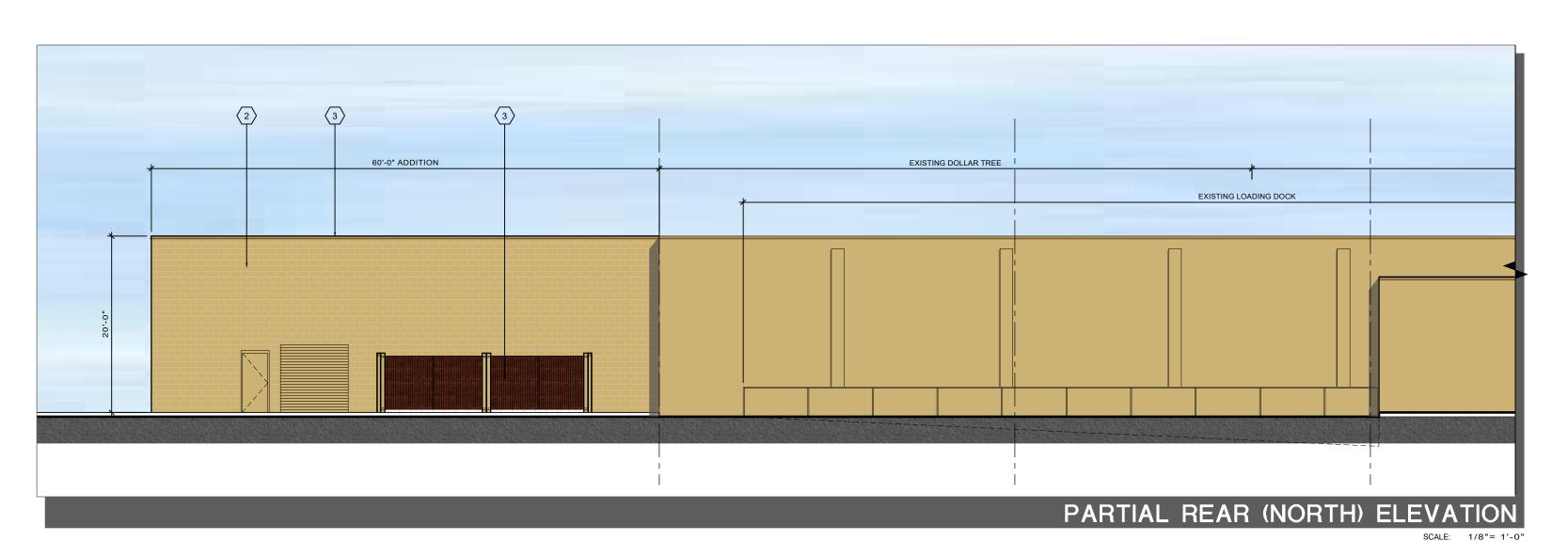
NO ACCESS TO SUNSET

EXISTING ACCESSIBLE ROUTE AND PARKING

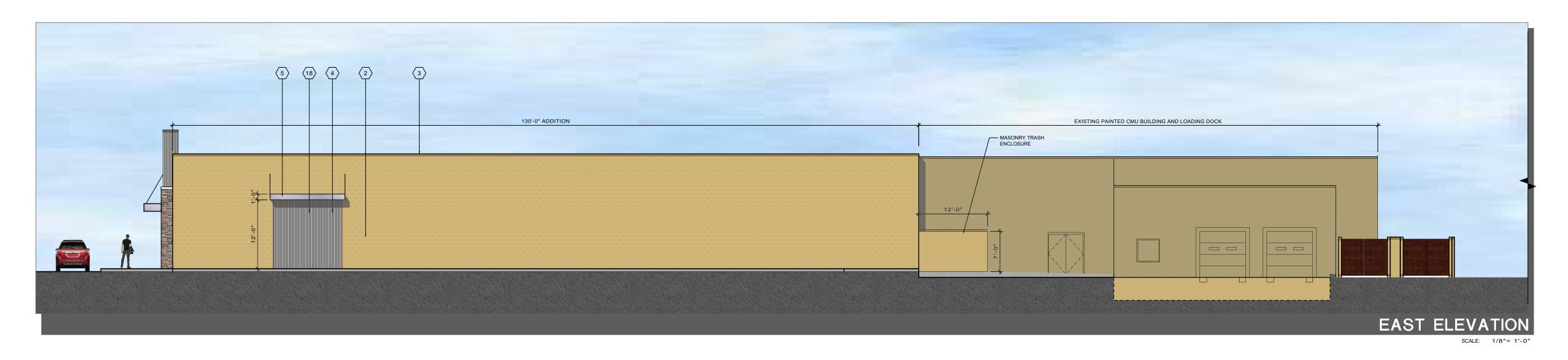


SHOREWOOD, WI 53211









- fiber cement siding, LAP siding by Nichiha. color SW 6083 SABLE
- CMU PAINT TO MATCH EXISTING BRICK SW 6143 BASKET BEIGE
- (3) NEW METAL COPING. COLOR SIERRA TAN
- NEW CORREGATED METAL PANEL ACCENT GALVALUME FINISH
- NEW SUNSCREEN METAL CANOPY CLEAR ANODIZED ALUMINUM
- 6 NEW ALUMINUM STOREFRONT w/1" INSULATED, LOW-E, CLEAR GLAZING CLEAR ANODIZED ALUMINUM
- - (7) COMPACTOR DOOR PAINTED TO MATCH MASONRY
  - PATCH EXISTING METAL PANELS AND PAINT TO MATCH BRICK
  - FIBER CEMENT, ARCHITECTURAL BLOCK PANEL BY NICHIHA COLOR: MOCHA
- CULTURED STONE MOUNTAIN LEDGE BY ELDORADO STONE
- EIFS NEW SANDPEBBLE FINISH EIFS, COLOR DRYVIT: 471- BEIGE
- EIFS NEW SANDPEBBLE FINISH EIFS, COLOR DRYVIT: 457B WHOLE WHEAT
- EIFS NEW SANDPEBBLE FINISH EIFS, COLOR DRYVIT: 386A PURE CREAM
- MASONRY TRASH ENCLOSURE PAINT TO MATCH BUILDING AND COMPOSITE WOOD GATES.
- (15) DOCK SEAL AND DOCK BUMPER
- (16) METAL FASCIA COLOR SIERRA TAN
- FIBER CEMENT LAP SIDING BY NICHIHA PAINTED TO MATCH SIERRA TAN
- (18) OVERHEAD DOOR PAINTED TO MATCH BUILDING



MATERIAL FINISH LEGEND

## SUNSET CROSSINGS - PET SUPPLIES PLUS 120 EAST SUNSET DRIVE LOCKARD WAUKESHA HOLDINGS, LLC CITY OF WAUKESHA WAUKESHA COUNTY WISCONSIN

2936
2936
294
297
Y

In the second of the se

INITIAL SUBMITTAL
TO CITY
MARCH 19, 2018

## PAGE INDEX

C-O	TITLE PAGE
C-1	DEMOLITION PLAN
C-2	PROPOSED SITE PLAN
C-3	PROPOSED GRADING PLAN
C-4	PROPOSED UTILITY PLAN
C-5	STANDARD DETAILS



CLIENT

Dustin Whitehead — dustinw@lockardonline.com — 319—277—8000

KEY ENGINEERING

JEREMY HINDS — jhinds@keyengineering.com — 414—455—6462

ROB NEWELL — rnewell@keyengineering.com — 414—939—7305

COURTNEY TOWLES — ctowles@keyengineering.com — 414—939—7314

MUNICIPALITY CONTACTS

MUNI CONTACT 1 — email@email.com — phone number

MUNI CONTACT 2 — email@email.com — phone number

JEREMY
L. HINDS
E-38775
OFFANKSVILLE,
ONAL

"THE INFORMATION SHOWN ON THIS DRAWING CONCERNING TYPE AND LOCATION OF UNDERGROUND UTILITIES IS NOT GUARANTEED TO BE ACCURATE OR ALL INCLUSIVE. THE CONTRACTOR IS RESPONSIBLE FOR MAKING HIS OWN DETERMINATIONS AS TO THE TYPE AND LOCATION OF UNDERGROUND UTILITIES AS MAY BE NECESSARY TO AVOID DAMAGE THERETO."

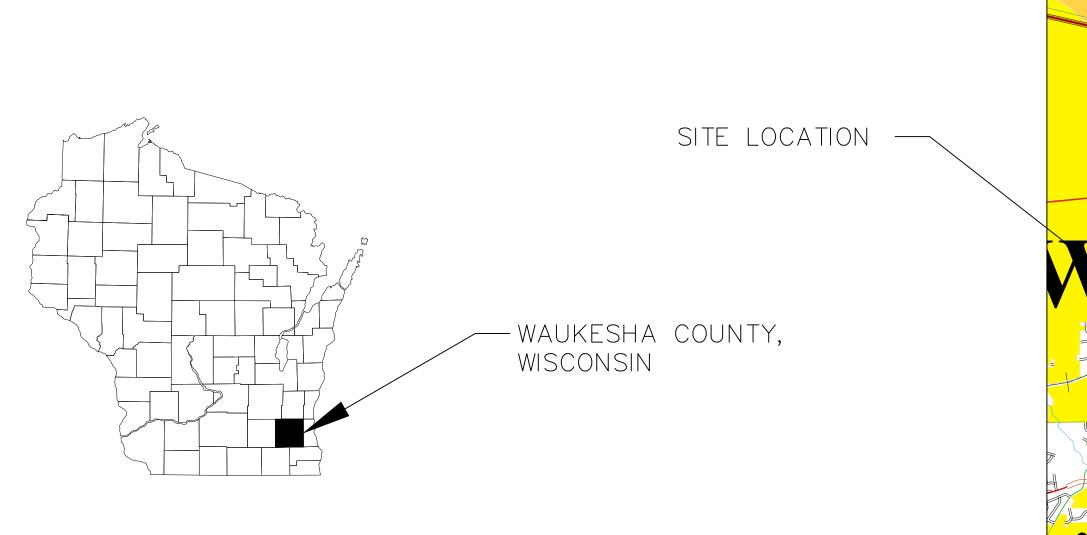
## REVISION NO. DESCRIPTION DATE BY DESIGNED BY JLH 3/16/18 DRAWN BY CAT 3/9/18 APPROVED BY JLH ISSUANCE TYPE PERMIT APPROVAL TBD

PROPOSED PLAN SET
120 E SUNSET DRIVE
LOCKARD WAUKESHA HOLDINGS, LLC
WAUKESHA, WI



1802—1315	745
PROJECT SCALE	, 000
SHEET NUMBER	7

 $\mathbf{C}$ - $\mathbf{0}$ 



## LEGEND

- SET IRON STAKEFOUND IRON PIPE
- P/L- PROPERTY LINE x 100.00 - EXISTING SPOT ELEVATION
- S SEWER MANHOLECOMMUNICATION MANHOLE
- © ELECTRIC MANHOLE
- □ − CATCH BASIN□ − TRAFFIC MANHOLE
- EM ELECTRIC METER

  GM GAS METER

  WV WATER VALVE
- GAS VALVE

  HYDRANT
- A TRAFFIC SIGNAL
- □ UTILITY BOX□ UTILITY POLE▼ FLOOD LIGHT

— E — E — UNDERGROUND ELECTRIC

— T — T — UNDERGROUND TELECOMMUNICATIONS

— OHE — OVERHEAD ELECTRIC

— G — UNDERGROUND GAS

— SAN — SANITARY SEWER

— ST — STORM SEWER

— OHE — OHE — CHAIN LINK FENCE

— HAND RAIL

(C2) - CURVE TABLE ITEM

(13) - SCHEDULE "B" ITEM

A - ENCROACHMENT ITEM

B-4 - BORING

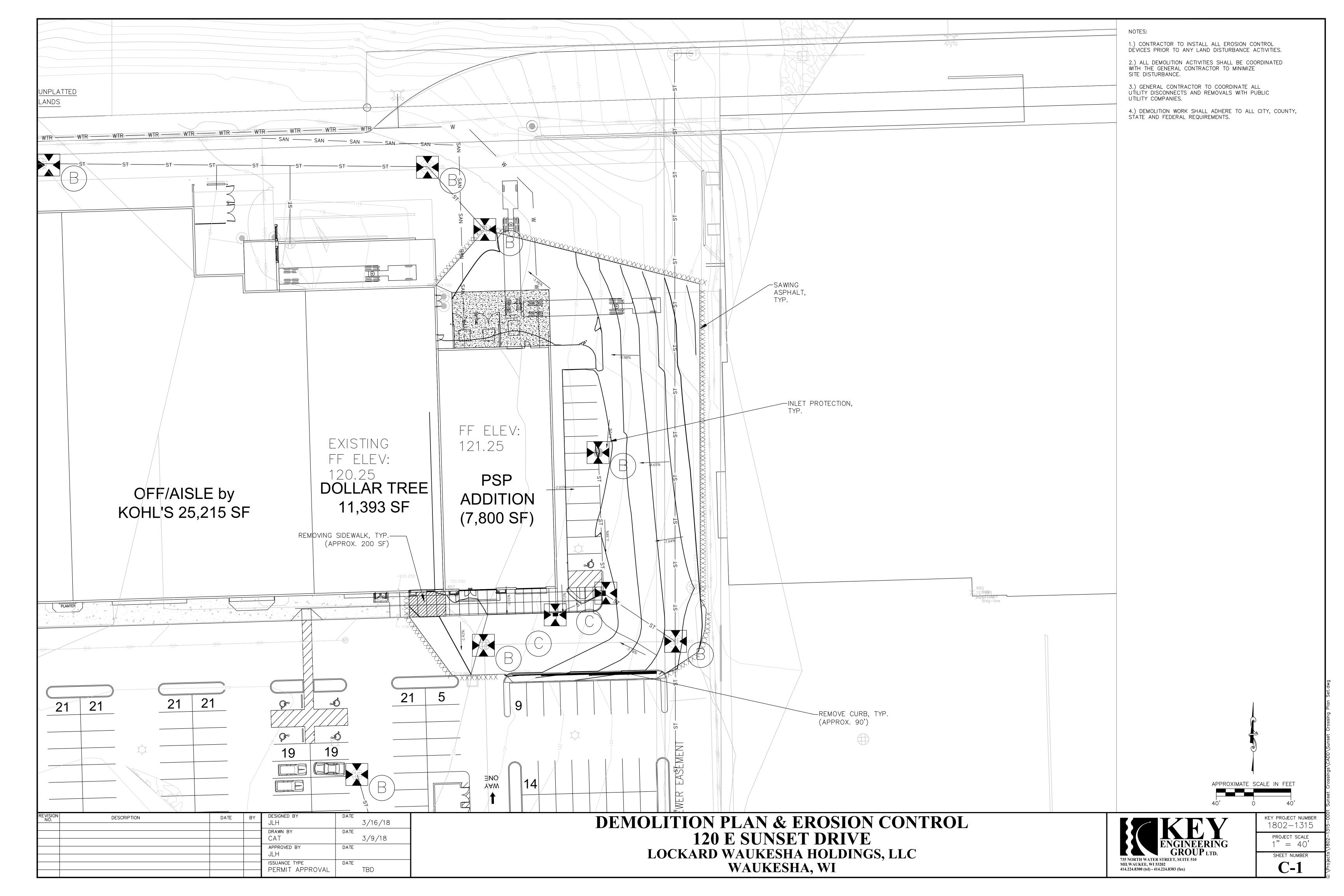
⊗ − CLEAN OUT

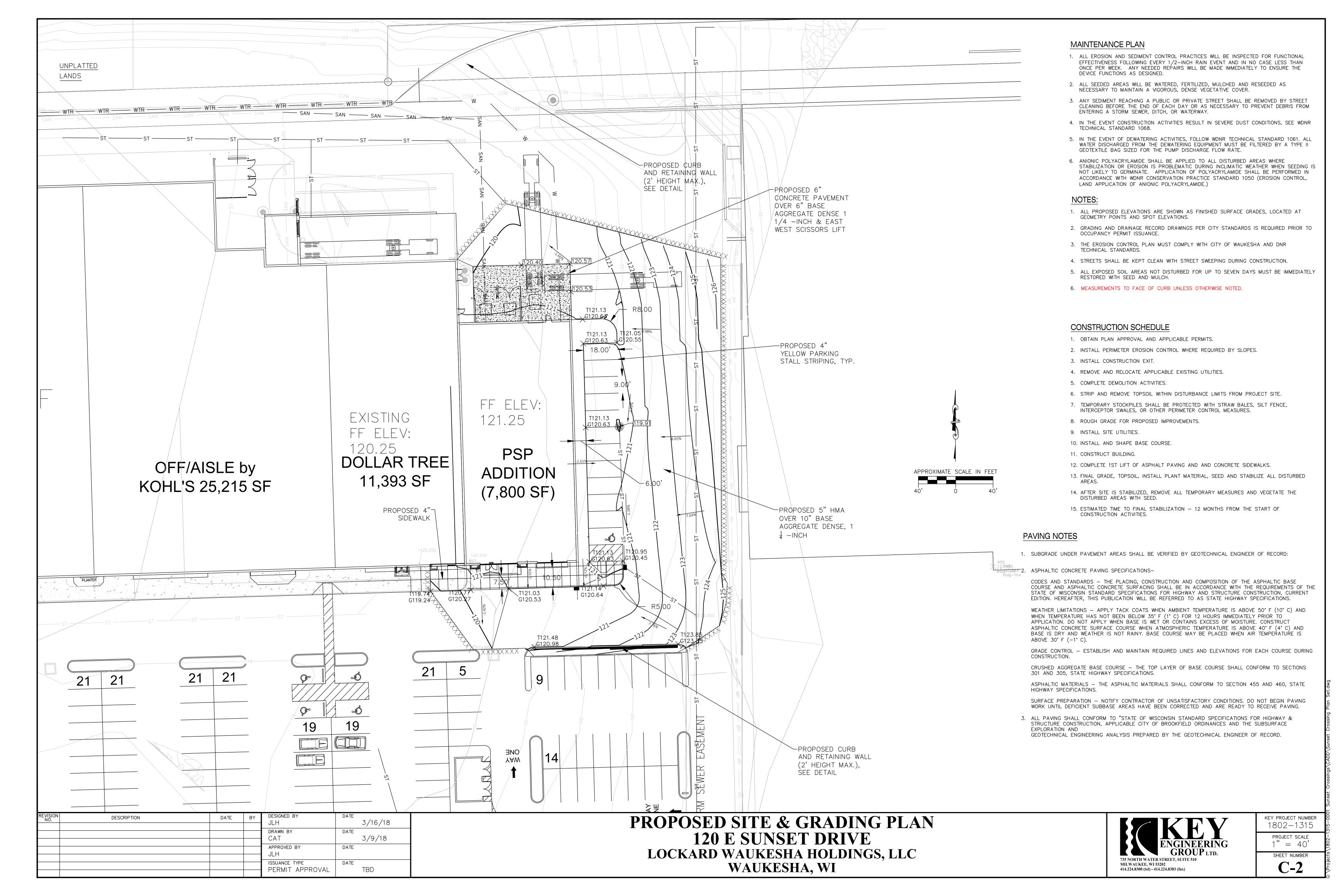
- TRANSFORMER

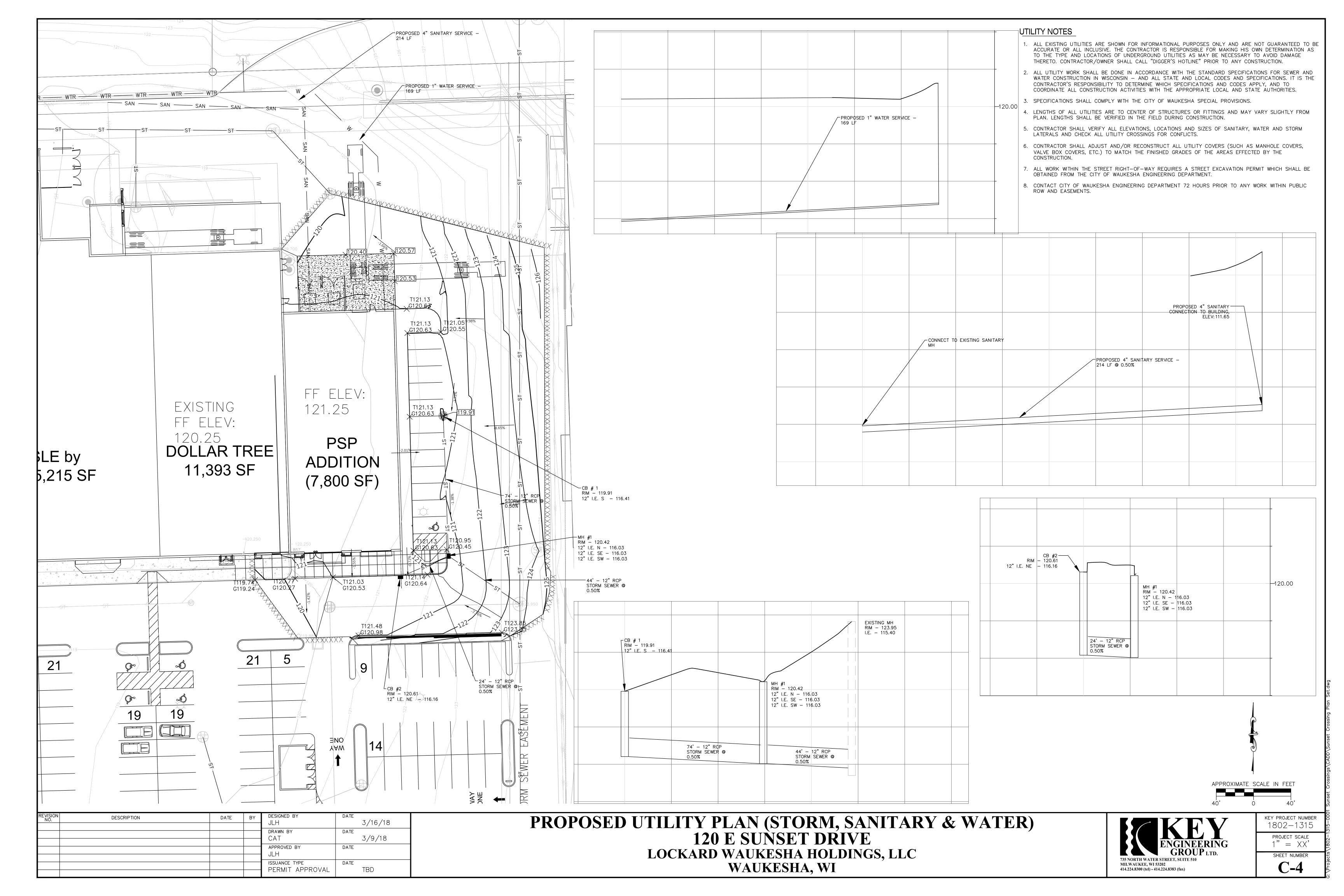
BOLLARD

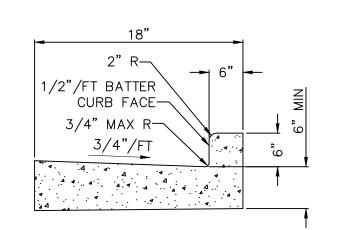
AC - AIR CONDITIONER

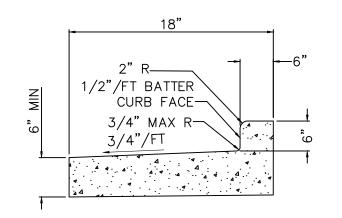
----- - UNDERGROUND WATER









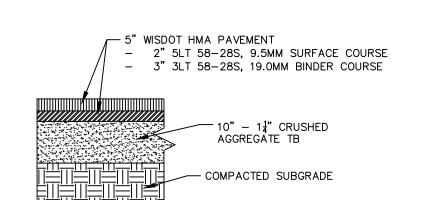


18" STANDARD CURB & GUTTER
NOT TO SCALE

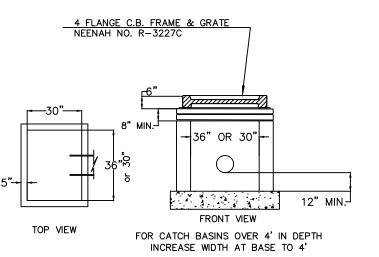
18" REJECT CURB & GUTTER
NOT TO SCALE

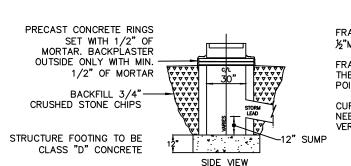
CONSTRUCTION JOINT-

DETAIL OF CURB & GUTTER TERMINI



HEAVY-DUTY ASPHALT PAVEMENT NOT TO SCALE



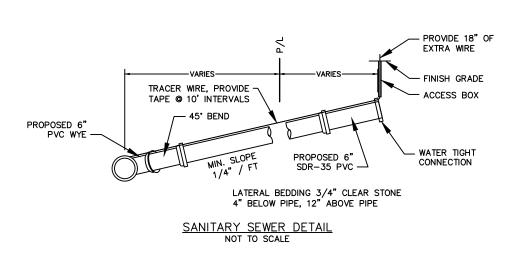


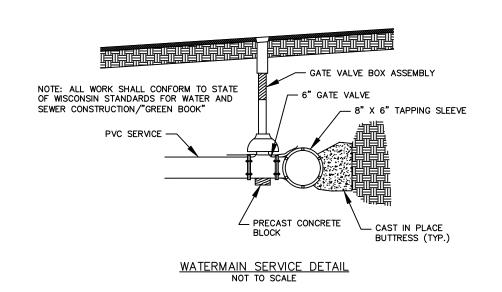
FRAME TO BE SET IN ½"MORTAR MINIMUM.

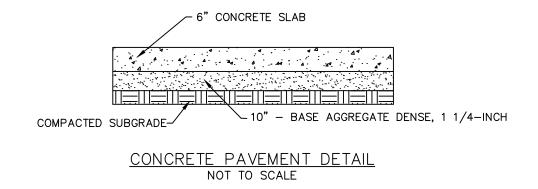
FRAMES SHALL NOT BE SET WITH THE USE OF WOOD SHIMS AND TUCK POINTING.

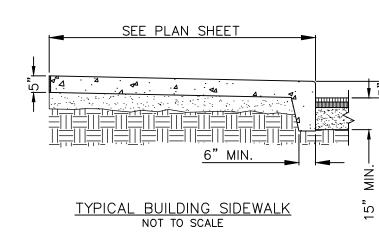
CURB CATCH BASIN FRAME & GRATE NEENAH NO: VERTICAL FACE—3067 OR 3067L

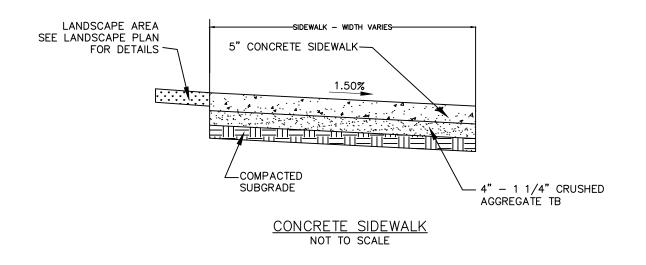
STANDARD CATCH BASIN DETAIL NOT TO SCALE

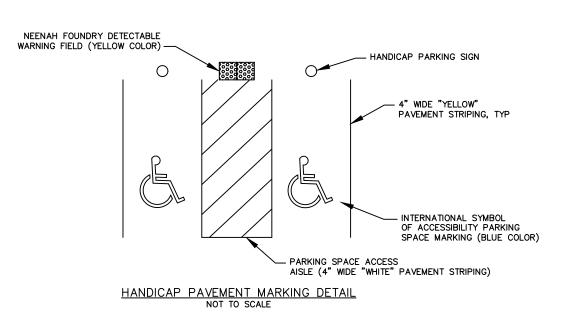


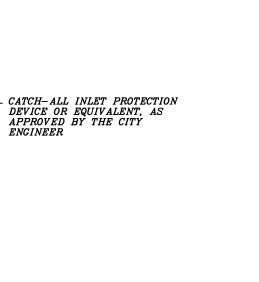


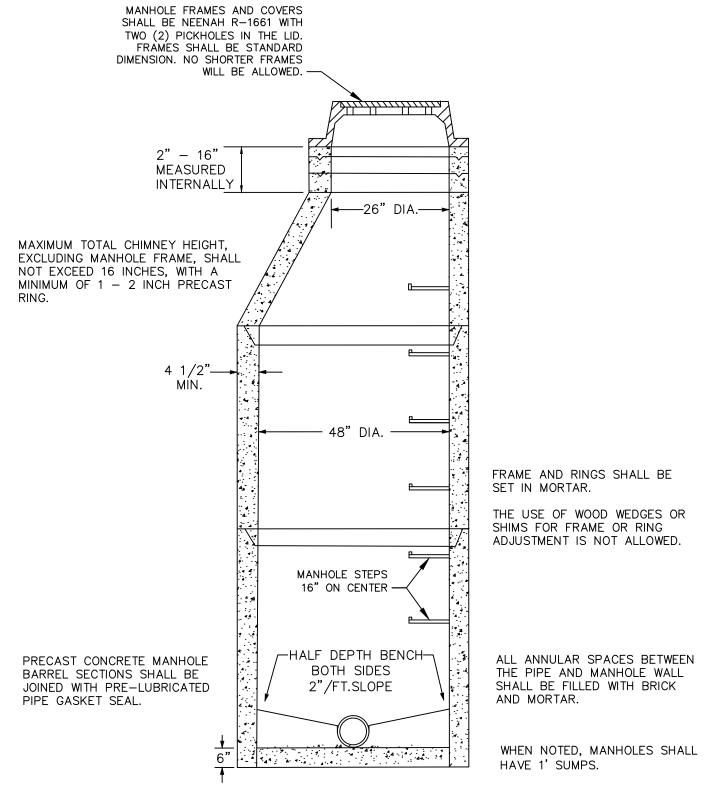












STANDARD STORM MANHOLE DETAIL NOT TO SCALE

REVISION NO.	DESCRIPTION	DATE	BY	BY DESIGNED BY  JLH		3/16/18
				DRAWN BY CAT	DATE	3/9/18
				APPROVED BY JLH	DATE	· ·
				ISSUANCE TYPE PERMIT APPROVAL	DATE	TBD

STANDARD DETAILS
120 E SUNSET DRIVE
LOCKARD WAUKESHA HOLDINGS, LLC
WAUKESHA, WI



KEY PROJECT NUMBER 1802—1315
project scale NTS
SHEET NUMBER
<b>C-5</b>