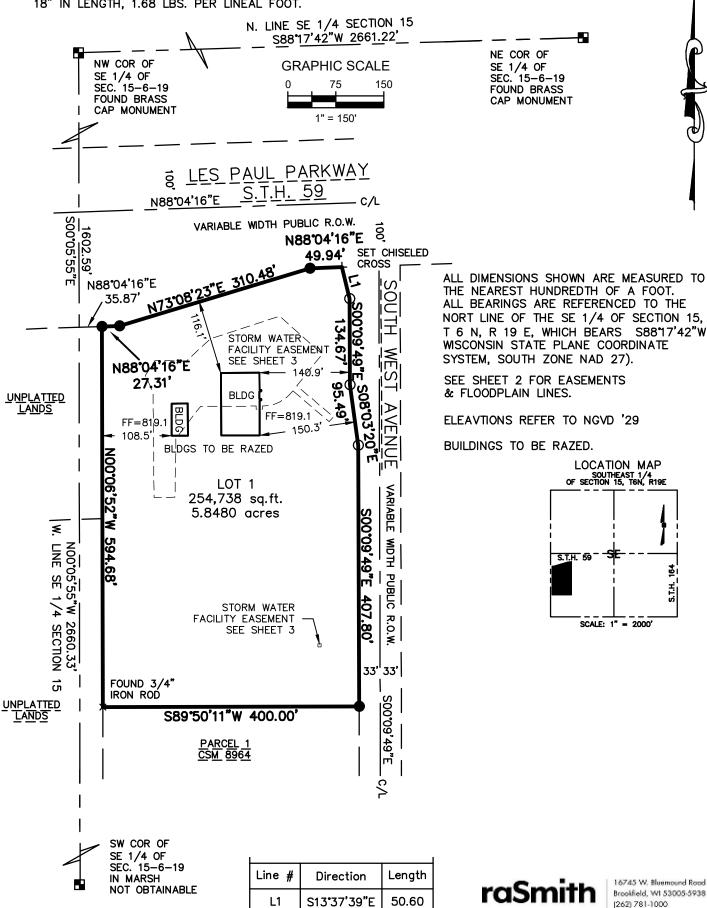
## CERTIFIED SURVEY MAP NO.

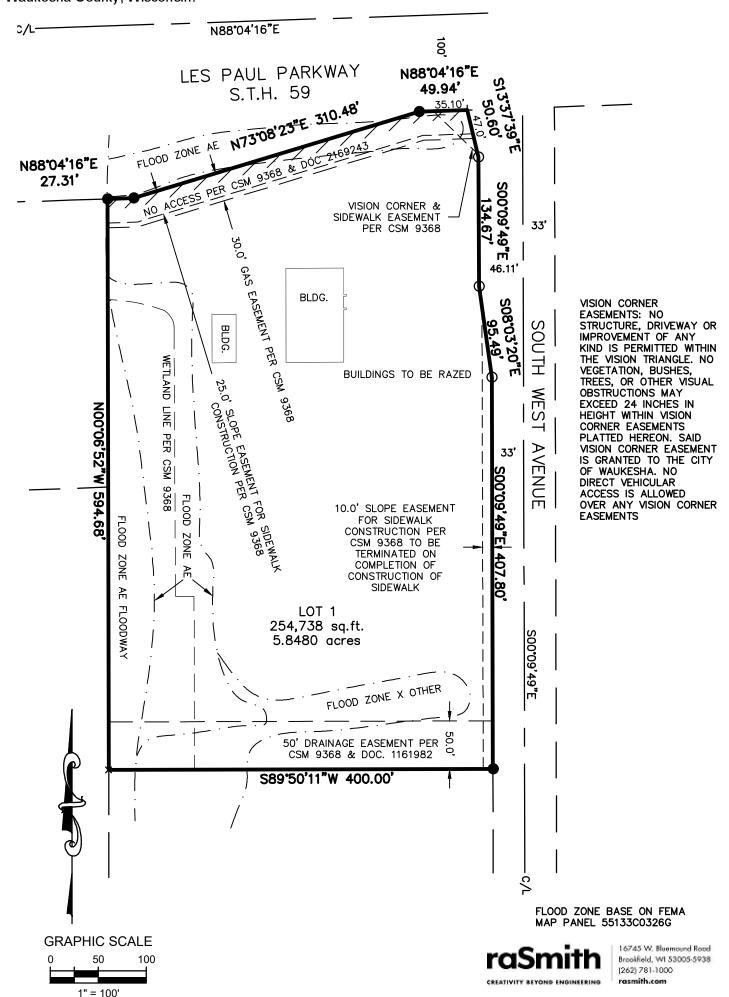
A division of Parcel 1 and part of Parcel 2 in Certified Survey Map No. 9368, all being a part of the Southwest 1/4 of the Southeast 1/4 of Section 15, Township 6 North, Range 19 East, in the City of Waukesha, Waukesha County, Wisconsin.

- INDICATES 1" IRON PIPE (FOUND), UNLESS NOTED
- INDICATES SET 1.315" O.D. IRON PIPE AT LEAST 18" IN LENGTH, 1.68 LBS. PER LINEAL FOOT.



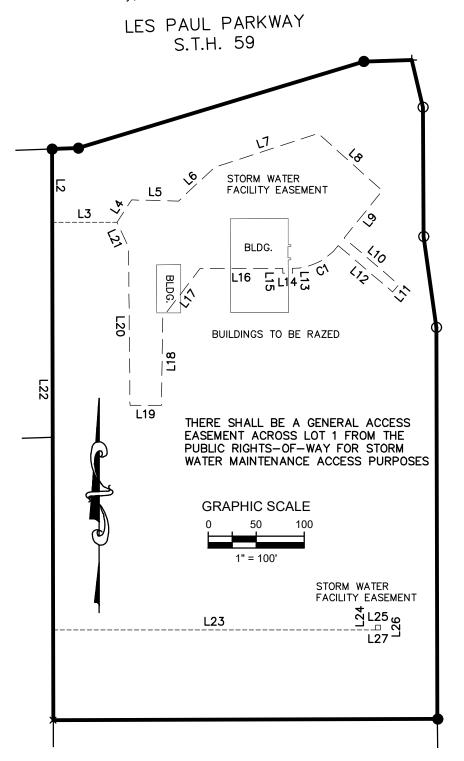
## CERTIFIED SURVEY MAP NO. \_\_\_\_\_

A division of Parcel 1 and part of Parcel 2 in Certified Survey Map No. 9368, all being a part of the Southwest 1/4 of the Southeast 1/4 of Section 15, Township 6 North, Range 19 East, in the City of Waukesha, Waukesha County, Wisconsin.



## CERTIFIED SURVEY MAP NO. \_\_\_\_\_

A division of Parcel 1 and part of Parcel 2 in Certified Survey Map No. 9368, all being a part of the Southwest 1/4 of the Southeast 1/4 of Section 15, Township 6 North, Range 19 East, in the City of Waukesha, Waukesha County, Wisconsin.



A SEPARATELY RECORDED STORM WATER MAINTENANCE AGREEMENT DESCRIBING THE RIGHTS, CONDITIONS, AND RESTRICTIONS OF THE STORM WATER FACILITIES IS RECORDED AT THE WAUKESHA COUNTY REGISTER OF DEEDS

ER OF DEEDS Line Table		
Line #	Direction	Length
L2	S00°06'52"E	76.26
L3	N89*53'08"E	67.35
L4	N33'33'22"E	27.85
L5	S88*32'46"E	48.86
L6	N46*46'59"E	50.83
L7	N71*49'44"E	114.03
L8	S4816'57"E	89.28
L9	S38°41'00"W	63.41
L10	S49*35'08"E	74.69
L11	S40°24'52"W	10.00
L12	N49*35'08"W	74.42
L13	S0012'39"E	5.00
L14	S89°47'21"W	10.00
L15	N00°12'39"W	5.00
L16	S89°53'17"W	86.44
L17	S37¶8'32"W	63.56
L18	S00°57'48"W	91.79
L19	S89°52'40"W	32.66
L20	N00°33'13"W	164.66
L21	N24°46'37"W	28.82
L22	S00°06'52"E	500.87
L23	N90°00'00"E	335.86
L24	N00°00'00"E	5.00
L25	N90°00'00"E	5.00
L26	S00°00'00"E	5.00
L27	N90°00'00"W	5.00

		Curve 1	able	
Curve #	Length	Radius	Chord Bearing	Chord
C1	55.12	59.50	S63°21'00"W	53.17



CERTIFIED SURVEY MAP NO	
of Parcel 1 and part of Parcel 2 in Certified Survey Map No. 93	368

A division of Parcel 1 and part of Parcel 2 in Certified Survey Map No. 9368, all being a part of the Southwest 1/4 of the Southeast 1/4 of Section 15, Township 6 North, Range 19 East, in the City of Waukesha, Waukesha County, Wisconsin.

a				
SURVE	·YOR'S	CHRI	I⊢IC:A	. 1 ⊢

STATE OF WISCONSIN } :SS WAUKESHA COUNTY }

I, JOHN P. CASUCCI, Professional Land Surveyor, do hereby certify:

THAT I have surveyed, divided and mapped a division of Parcel 1 and part of Parcel 2 in Certified Survey Map No. 9368, all being a part of the Southwest 1/4 of the Southeast 1/4 of Section 15, Township 6 North, Range 19 East, in the City of Waukesha, Waukesha County, Wisconsin, bounded and described as follows:

Commencing at the Northeast corner of the Southeast 1/4 of said Section 15; thence South 88°17' 42" West along the North line of said 1/4 Section a distance of 2661.22 feet to the Northwest corner of the Southeast 1/4 of said Section 15; thence South 00°05' 55" East along the West line of said 1/4 Section a distance of 1602.59 feet to a point; thence North 88°04' 16" East 35.87 feet to a point in the South line of Les Paul Parkway and the point of beginning of lands to be described; thence continuing North 88°04' 16" East along said South line 27.31 feet to a point; thence North 73°08' 23" East along said South line 310.48 feet to a point; thence North 88°04' 16" East along said South line 49.94 feet to a point in the West line of South West Avenue; thence South 13°37' 39" East along said West line 50.60 feet to a point; thence South 00°09' 49" East along said West line 134.67 feet to a point; thence South 08°03' 20" East along said West line 95.49 feet to a point; thence South 00°09' 49" East along said West line 407.80 feet to the Northeast corner of Parcel 1 of Certified Survey Map No. 8964; thence South 89°50' 11" West along the North line of said Parcel 400.00 feet to the Northwest corner of said parcel; thence North 00°06' 52" West 594.68 feet to the point of beginning.

Said lands contain 254,738 square feet or 5.8480 acres.

THAT I have made the survey, land division and map by the direction of KWIK TRIP, INC, owner.

THAT the map is a correct representation of all the exterior boundaries of the land surveyed and the land division thereof made.

THAT I have fully complied with Chapter 236 of the Wisconsin Statutes and the Land Division and Ordinances of the City of Waukesha in surveying, dividing, and mapping the same.

2/14/2020		(SEAL)
DATE	JOHN P. CASUCCI	_
	PROFESSIONAL LAND SURVEYOR	S-2055

A division of Parcel 1 and part of Parcel 2 in Certified Survey Map No. 9368, all being a part of the Southwest 1/4 of the Southeast 1/4 of Section 15, Township 6 North, Range 19 East, in the City of Waukesha, Waukesha County, Wisconsin.

## **OWNER'S CERTIFICATE**

KWIK TRIP, INC, a corporation duly organized and existing under and by virtue of the laws of the State of Wisconsin, as owner, certifies that said corporation has caused the land described on this map to be surveyed, divided, and mapped in accordance with the requirements of Chapter 236 of the Wisconsin Statutes and the Land Division and Ordinances of the City of Waukesha.

KWIK TRIP, INC, does further certify that this map is required by S.236.10 or 236.12 to be submitted to the following for approval or objection: City of Waukesha

IN Witness Whereof, KWIK TRIP, INC	C. has caused these presents to	be signed by
, its	, this day o	f, 2020.
STATE OF WISCONSIN }		
:SS COUNTY }		
PERSONALLY came before me this	day of	, 2020,
, of the above	named KWIK TRIP, INC, to me	known to be the person
who executed the foregoing instrument, and t	o me known to be the	of said corporation.
and acknowledged that he executed the focorporation, by its authority.		
		(SEAL)
	Notary Public, State of	f
	My Commission Expire	

CERTIFIED SURVET MAP NO.	CERTIFIED SURVEY MAP NO	
--------------------------	-------------------------	--

A division of Parcel 1 and part of Parcel 2 in Certified Survey Map No. 9368, all being a part of the Southwest 1/4 of the Southeast 1/4 of Section 15, Township 6 North, Range 19 East, in the City of Waukesha, Waukesha County, Wisconsin.

<u>PLANNING CO</u>	MMISSION OF CERTIFICATE OF APPROVAL
Certified Survey Map accep	pted by the Planning Commission of the City of Waukesha on this
day of	, 2020.
	SHAWN REILLY, MAYOR, CHAIRPERSON
	, SECRETARY
00111011	
<u>COMMON</u>	COUNCIL CERTIFICATE OF APPROVAL
Certified Survey Map approved by t	the Common Council of the City of Waukesha on this
day of	, 2020.
	SHAWN REILLY, MAYOR
	GINA L KOZLIK CITY CLERK