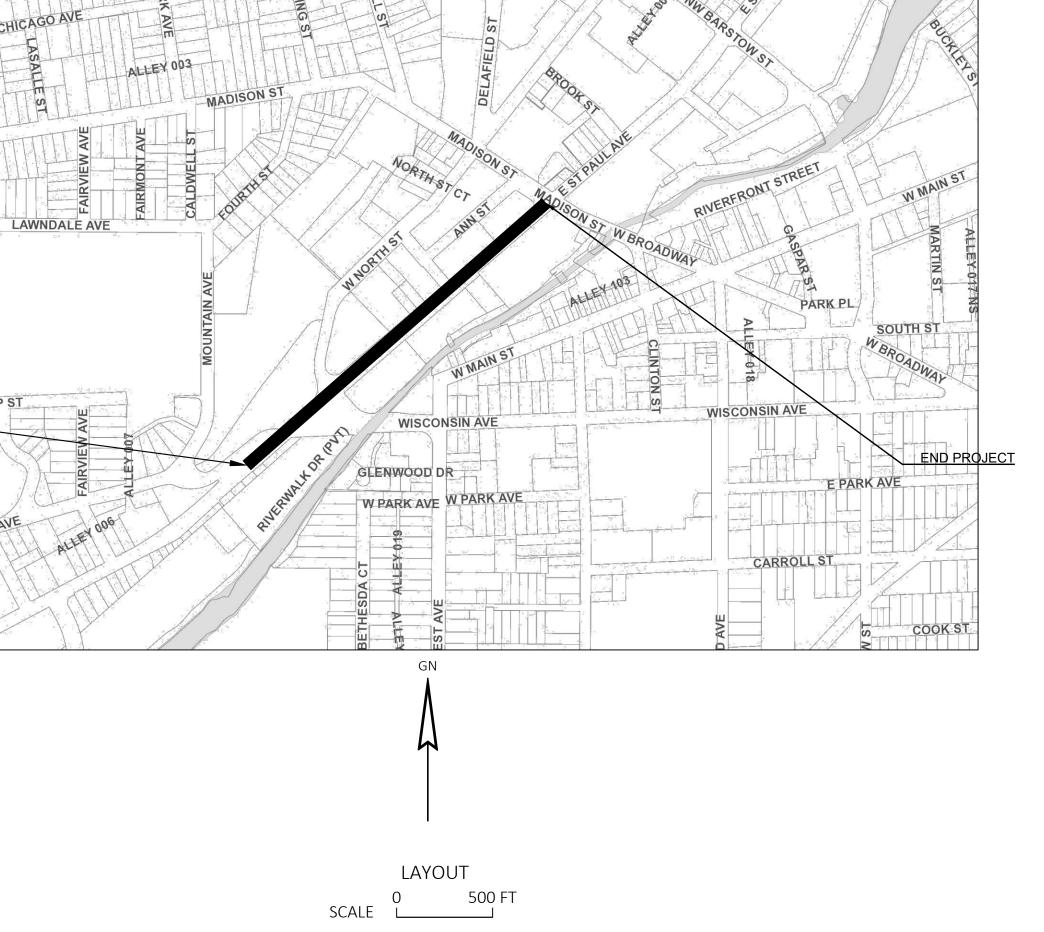
					DE TRANSP
		CONVER	NTIONAL SYMBOLS		
•	SECTION LINE QUARTER LINE SIXTEENTH LINE NEW REFERENCE LINE NEW R/W LINE EXISTING R/W OR HE LINE PROPERTY LINE LOT, TIE & OTHER	P.L.	CORNER SYMBOL SECTION CORNER MONUMENT GEODETIC SURVEY MONUMENT SIXTEENTH CORNER MONUMENT	W MONUMENT O BE SET) NN-MONUMENTED W POINT UND IRON PIN IP -INCH UNLESS NOTED) F-PREMISE	
	MINOR LINES SLOPE INTERCEPT			PENSABLE NON-COMPENSABLE	
	CORPORATE LIMITS UNDERGROUND FACILITY (COMMUNICATIONS, ELECTRIC, ETC) NEW R/W (FEE OR HE)	W (TYPE)	ELECTRIC POLE TELEPHONE POLE PEDESTAL (LABEL TYPE) (TV, TEL, ELEC, ETC.)	$ \begin{array}{c c} \bullet & & & \\ \bullet & & & & \\ \bullet & & & & & \\ \times & & & & & \\ \end{array} $	
	(HATCHING VARIES BY OWNER)		ACCESS RESTRICTED BY ACQUISITION		сн
	EASEMENT AREA EASEMENT AREA		NO ACCESS (BY STATUTORY AUTHOR ACCESS RESTRICTED (BY PREVIOUS	ITY)	
	(PERMANENT LIMITED OR RESTRICTED DEVELOPMENT)	· <u>····</u> ·······························	PROJECT OR CONTROL) NO ACCESS (NEW HIGHWAY)		
			PARCEL NUMBER 25 U	FILITY NUMBER 40	
	BUILDING TO BE REMO		PARALLEL OFFSETS		
	CONVE		ABBREVIATIONS		
	ACCESS RIGHTS ACRES AHEAD ALUMINUM AND OTHERS BACK BLOCK CENTERLINE CERTIFIED SURVEY MAP CONCRETE	AR AC AH ALUM ET AL BK BLK C/L CSM CONC	POINT OF INTERSECTION PROPERTY LINE RECORDED AS REEL / IMAGE REFERENCE LINE REMAINING RESTRICTIVE DEVELOPMENT EASEMENT RIGHT RIGHT OF WAY	PI PL (100') R⁄I R∕L REM RDE RT	BEGIN PROJECT
	COUNTY COUNTY TRUNK HIGHWAY DISTANCE CORNER DOCUMENT NUMBER EASEMENT EXISTING GAS VALVE GRID NORTH HIGHWAY EASEMENT IDENTIFICATION	CONC CTH DIST COR DOC EASE EX GV GN HE ID	SECTION SEPTIC VENT SQUARE FEET STATE TRUNK HIGHWAY STATION TELEPHONE PEDESTAL TEMPORARY LIMITED EASEMENT TRANSPORTATION PROJECT PLAT UNITED STATES HIGHWAY	SEC SEPV SF STH STA TP TLE TPP USH	T. 4 N. T. 3 N.
	LAND CONTRACT LEFT	LC LT	VOLUME	V	
	MONUMENT NATIONAL GEODETIC SURVE NUMBER OUTLOT PAGE POINT OF TANGENCY PERMANENT LIMITED EASEMENT POINT OF BEGINNING	MON Y NGS NO OL P PT PLE POB	CURVE DATALONG CHORDLCHLONG CHORD BEARINGLCBRADIUSRDEGREE OF CURVEDCENTRAL ANGLE\triangle / DeltLENGTH OF CURVELTANGENTT	UTILI w    	VENTIONAL <u>TY SYMBOLS</u> WATER GAS TELEPHONE OVERHEAD TRANSMISSION LINES ELECTRIC CABLE TELEVISION FIBER OPTIC
	POINT OF BEGINNING POINT OF CURVATURE POINT OF COMPOUND CURVE	PC	DIRECTION AHEAD DA DIRECTION BACK DB		SANITARY SEWER STORM SEWER

FILE NAME : V:\SURVEY\WK\76-0146.00 CITY OF WAUKESHA\CADD\C3D\SHEETSPLAN\27180421\_4.01\_TS.DWG LAYOUT NAME: TPP Title 34x22

# **STATE OF WISCONSIN** EPARTMENT OF TRANSPORTATION **PORTATION PROJECT PLAT TITLE SHEET PROJECT NO. 2718-04-21**

## **MOUNTAIN AVE - MADISON ST** W. ST PAUL AVE WAUKESHA COUNTY



NOTES:

ALL NEW RIGHT-OF-WAY MONUMENTS WILL BE TYPE 2 (TYPICALLY <sup>3</sup>/<sub>4</sub>" X 24" IRON REBARS), UNLESS OTHERWISE NOTED, AND WILL BE PLACED PRIOR TO THE COMPLETION OF THE PROJECT

ALL RIGHT-OF-WAY LINES DEPICTED IN THE NON-ACQUISITION AREAS ARE INTENDED TO RE-ESTABLISH EXISTING RIGHT-OF-WAY LINES AS DETERMINED FROM PREVIOUS PROJECTS, OTHER RECORDED DOCUMENTS, OR FROM CENTERLINE OF EXISTING PAVEMENTS.

RIGHT-OF-WAY BOUNDARIES ARE DEFINED WITH COURSES OF THE PERIMETER OF THE HIGHWAY LANDS REFERENCED TO THE U.S. PUBLIC LAND SURVEY SYSTEM OR OTHER "SURVEYS" OF PUBLIC RECORD.

REFERENCE LINES.

A TEMPORARY LIMITED EASEMENT (TLE) IS A RIGHT FOR CONSTRUCTION PURPOSES, AS DEFINED HEREIN, INCLUDING THE RIGHT TO OPERATE NECESSARY EQUIPMENT THEREON, THE RIGHT OF INGRESS AND EGRESS, AS LONG AS REQUIRED FOR SUCH PUBLIC PURPOSE, INCLUDING THE RIGHT TO PRESERVE, PROTECT, REMOVE, OR PLANT THEREON ANY VEGETATION THAT THE HIGHWAY AUTHORITIES MAY DEEM DESIRABLE. ALL (TLES) ON THIS PLAT EXPIRE AT THE COMPLETION OF THE CONSTRUCTION PROJECT FOR WHICH THIS INSTRUMENT IS GIVEN.

A PERMANENT LIMITED EASEMENT (PLE) IS A RIGHT FOR CONSTRUCTION AND MAINTENANCE PURPOSES, AS DEFINED HEREIN, INCLUDING THE RIGHT TO OPERATE NECESSARY EQUIPMENT THEREON AND THE RIGHT OF INGRESS AND EGRESS, AS LONG AS REQUIRED FOR SUCH PUBLIC PURPOSE, INCLUDING THE RIGHT TO PRESERVE, PROTECT, REMOVE, OR PLANT THEREON ANY VEGETATION THAT THE HIGHWAY AUTHORITIES MAY DEEM DESIRABLE, BUT WITHOUT PREJUDICE TO THE OWNER'S RIGHTS TO MAKE OR CONSTRUCT IMPROVEMENTS ON SAID LANDS OR TO FLATTEN THE SLOPES, SAID ACTIVITIES WILL NOT IMPAIR OR OTHERWISE ADVERSELY AFFECT THE HIGHWAY FACILITIES.

PROPERTY LINES SHOWN ON THIS PLAT ARE DRAWN FROM DATA DERIVED FROM MAPS AND DOCUMENTS OF PUBLIC RECORD AND/OR EXISTING OCCUPATIONAL LINES. THIS PLAT MAY NOT BE A TRUE REPRESENTATION OF EXISTING PROPERTY LINES, EXCLUDING RIGHT-OF-WAY, AND SHOULD NOT BE USED AS A SUBSTITUTE FOR AN ACCURATE FIELD SURVEY.

FOR THE LATEST ACCESS/DRIVEWAY INFORMATION, CONTACT THE PLANNING UNIT OF THE CITY OF WAUKESHA

PARCEL IDENTIFICATION NUMBERS MAY NOT POINT TO ALL AREAS OF ACQUISITION, AS NOTED ON THE SCHEDULE OF LANDS & INTERESTS REQUIRED.

THE NOTES, CONVENTIONAL SIGNS, AND ABBREVIATIONS ARE ASSOCIATED WITH EACH TRANSPORTATION PROJECT PLAT FOR PROJECT 2718-04-21

POSITIONS SHOWN ON THIS PLAT ARE WISCONSIN STATE PLANE COORDINATES, SOUTH ZONE NAD27, IN U.S. SURVEY FEET. VALUES ARE GROUND COORDINATES, GROUND BEARINGS, AND GROUND DISTANCES.

DIMENSIONING FOR THE NEW RIGHT-OF-WAY IS MEASURED ALONG AND PERPENDICULAR TO THE NEW

PROJECT NUMBER	2718-04-21
Sheet 2 of 2	
AMENDMENT NO:	

4.01

APPRAISAL PLAT DATE :

### TRANSPORTATION PROJECT PLAT NO: 2718-04-21 - 4.01

THAT PART OF NORTHEAST 1/4 OF THE SOUTHWEST 1/4 OF SECTION 3, TOWNSHIP 6 NORTH, RANGE 19 EAST, CITY OF WAUKESHA, WAUKESHA COUNTY, WISCONSIN

RELOCATION ORDER W. ST PAUL AVE., MOUNTAIN AVE. - MADISON ST. WAUKESHA COUNTY

TO PROPERLY ESTABLISH, LAY OUT, WIDEN, ENLARGE, EXTEND, CONSTRUCT, RECONSTRUCT, IMPROVE, OR MAINTAIN A PORTION OF THE HIGHWAY DESIGNATED ABOVE, THE STATE OF WISCONSIN DEPARTMENT OF TRANSPORTATION DEEMS IT NECESSARY TO RELOCATE OR CHANGE SAID HIGHWAY AND ACQUIRE CERTAIN LANDS AND INTERESTS OR RIGHTS IN LANDS FOR THE ABOVE PROJECT.

TO EFFECT THIS CHANGE, PURSUANT TO AUTHORITY GRANTED UNDER SECTION 84.02 (3), 84.09, AND 84.30, WISCONSIN STATUTES, THE CITY OF WAUKESHA HEREBY ORDERS THAT:

1. THAT PORTION OF SAID HIGHWAY AS SHOWN ON THIS PLAT IS LAID OUT AND ESTABLISHED TO THE LINES AND WIDTHS AS SO SHOWN FOR THE ABOVE PROJECT. 2. THE LANDS OR INTERESTS OR RIGHTS IN LANDS AS SHOWN ON THIS PLAT ARE REQUIRED BY THE DEPARTMENT FOR THE ABOVE PROJECT AND SHALL BE ACQUIRED IN THE NAME OF THE STATE OF WISCONSIN, PURSUANT TO THE PROVISIONS OF SECTION 84.09 (1) OR (2), WISCONSIN STATUTES.

### NOTES:

4

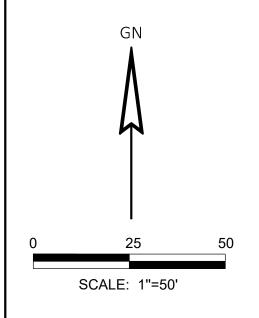
POSITIONS SHOWN ON THIS PLAT ARE WISCONSIN STATE PLANE COORDINATES, SOUTH ZONE NAD27, IN U.S. SURVEY FEET. VALUES ARE GROUND COORDINATES, GROUND BEARINGS, AND GROUND DISTANCES.

ALL NEW RIGHT-OF-WAY MONUMENTS WILL BE TYPE 2 (TYPICALLY <sup>3</sup>/<sub>4</sub>" X 24" IRON REBARS), UNLESS OTHERWISE NOTED, AND WILL BE PLACED PRIOR TO THE COMPLETION OF THE PROJECT.

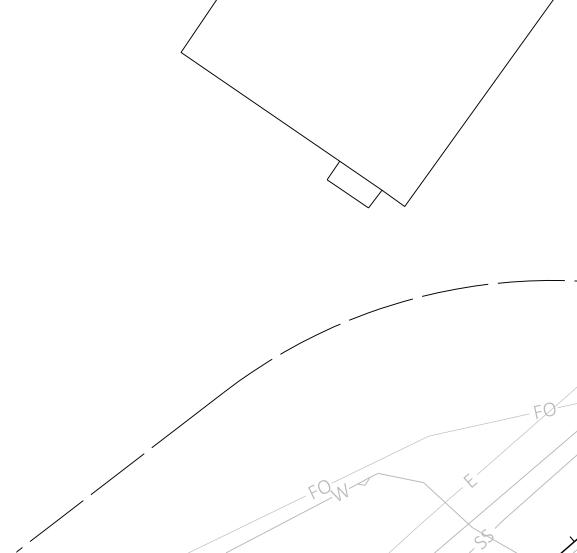
FOR THE LATEST ACCESS/DRIVEWAY INFORMATION, CONTACT THE PLANNING UNIT OF THE WISCONSIN DEPARTMENT OF TRANSPORTATION OFFICE IN WAUKESHA

COURSE TABLE			
100-101	S48° 58' 24"W	30.34'	
101-102	S49° 01' 56"W	278.42'	
102-103	S40° 58' 04"E	28.67'	
103-104	N87° 42' 05"E	18.40'	
104-105	S54° 27' 33"W	29.83'	
105-106	S48° 53' 09"W	157.60'	
106-107	N40° 58' 19"W	37.74'	
107-102	N49° 01' 56"E	172.93'	

Point	Station	Offset
108	103+92.99	44.72'
100	106+81.70	0.00'
101	106+51.35	0.00'
102	103+72.93	0.00'
103	103+72.93	28.67'
104	103+87.29	40.16'
105	103+57.60	37.34'
106	102+00.00	37.74'
107	102+00.00	0.00'
T108	1032+92.99	44.72'
T109	103+59.10	41.50'
T110	102+00.00	41.50'



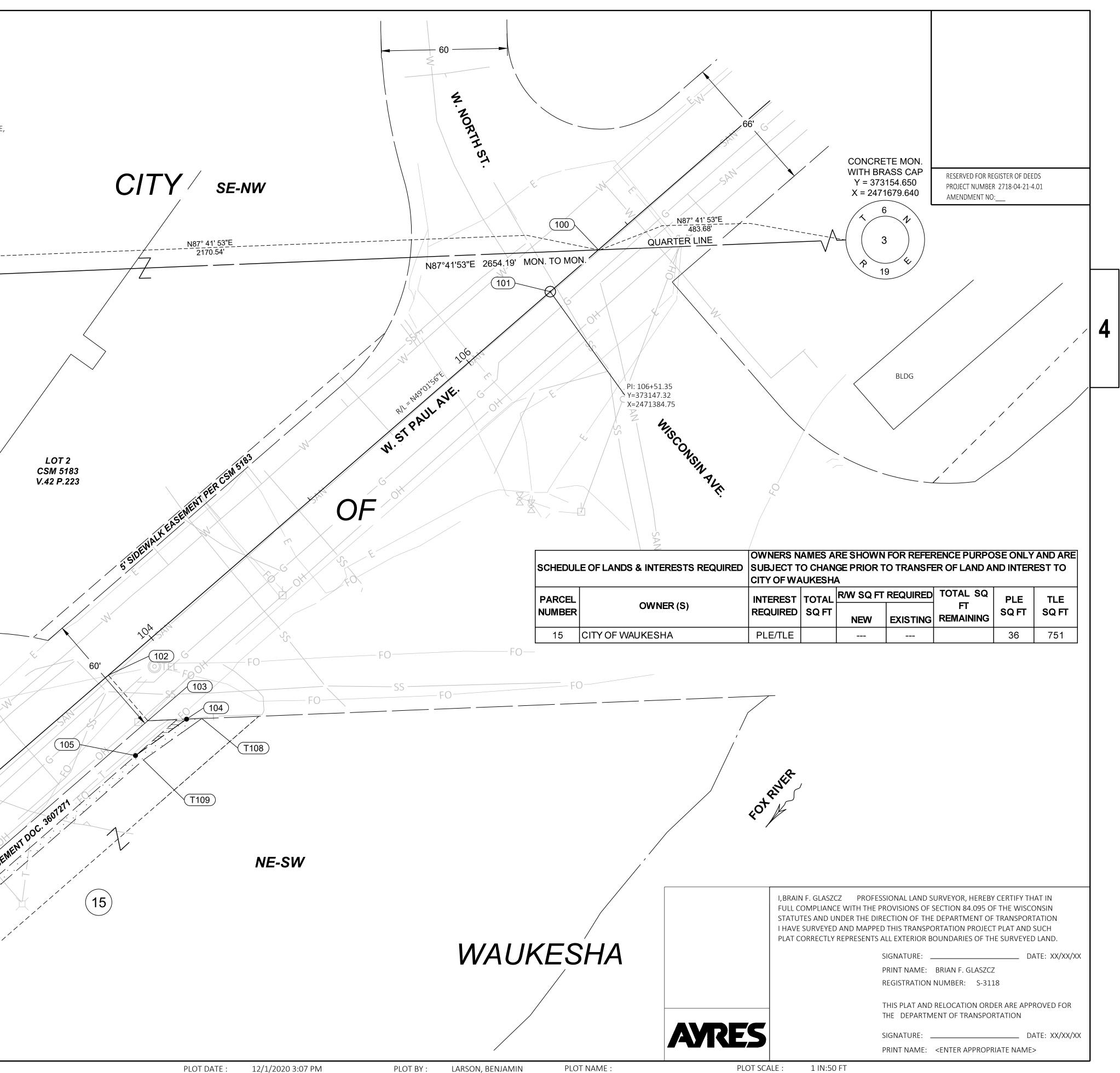
FOR ADDITIONAL INFORMATION REFER TO THE TITLE SHEET, RECORDED AS SHEET 2 OF 2



BP 102+00.00 Y=372851.397 X=2471043.933

BLDG

FILE NAME : V:\SURVEY\WK\76-0146.00 CITY OF WAUKESHA\CADD\C3D\SHEETSPLAN\27180421\_4.01.DWG APPRAISAL PLAT DATE : \_\_\_



2718-04-21 - 4.01

### TRANSPORTATION PROJECT PLAT NO: 2718-04-21 - 4.02

THAT PART OF LOT 2 OF CSM 5183 LOCATED IN THE SOUTHEAST 1/4 OF THE NORTHWEST 1/4 AND THE NORTHEAST 1/4 OF THE SOUTHWEST 1/4, THAT PART OF LOT 1 AND LOT 2 OF CSM 10422 LOCATED IN THE SOUTHEAST 1/4 OF THE NORTHWEST 1/4 AND THE NORTHEAST 1/4 OF THE SOUTHWEST 1/4, AND THAT PART OF THE SOUTHEAST 1/4 OF THE NORTHWEST 1/4, THE ALL LOCATED IN SECTION 3, TOWNSHIP 6 NORTH, RANGE 19 EAST, CITY OF WAUKESHA, WAUKESHA COUNTY, WISCONSIN.

RELOCATION ORDER W. ST PAUL AVE., MOUNTAIN AVE. - MADISON ST. WAUKESHA COUNTY

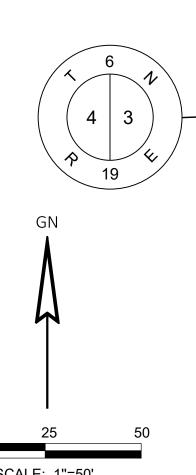
O PROPERLY ESTABLISH, LAY OUT, WIDEN, ENLARGE, EXTEND, CONSTRUCT, RECONSTRUCT, IMPROVE, OR MAINTAIN A PORTION OF THE HIGHWAY DESIGNATED ABOVE, THE STATE OF WISCONSIN DEPARTMENT OF TRANSPORTATION DEEMS IT NÉCESSARY TO RELOCATE OR CHANGE SAID HIGHWAY AND ACQUIRE CERTAIN LANDS AND INTERESTS OR RIGHTS IN LANDS FOR THE ABOVE PROJECT.

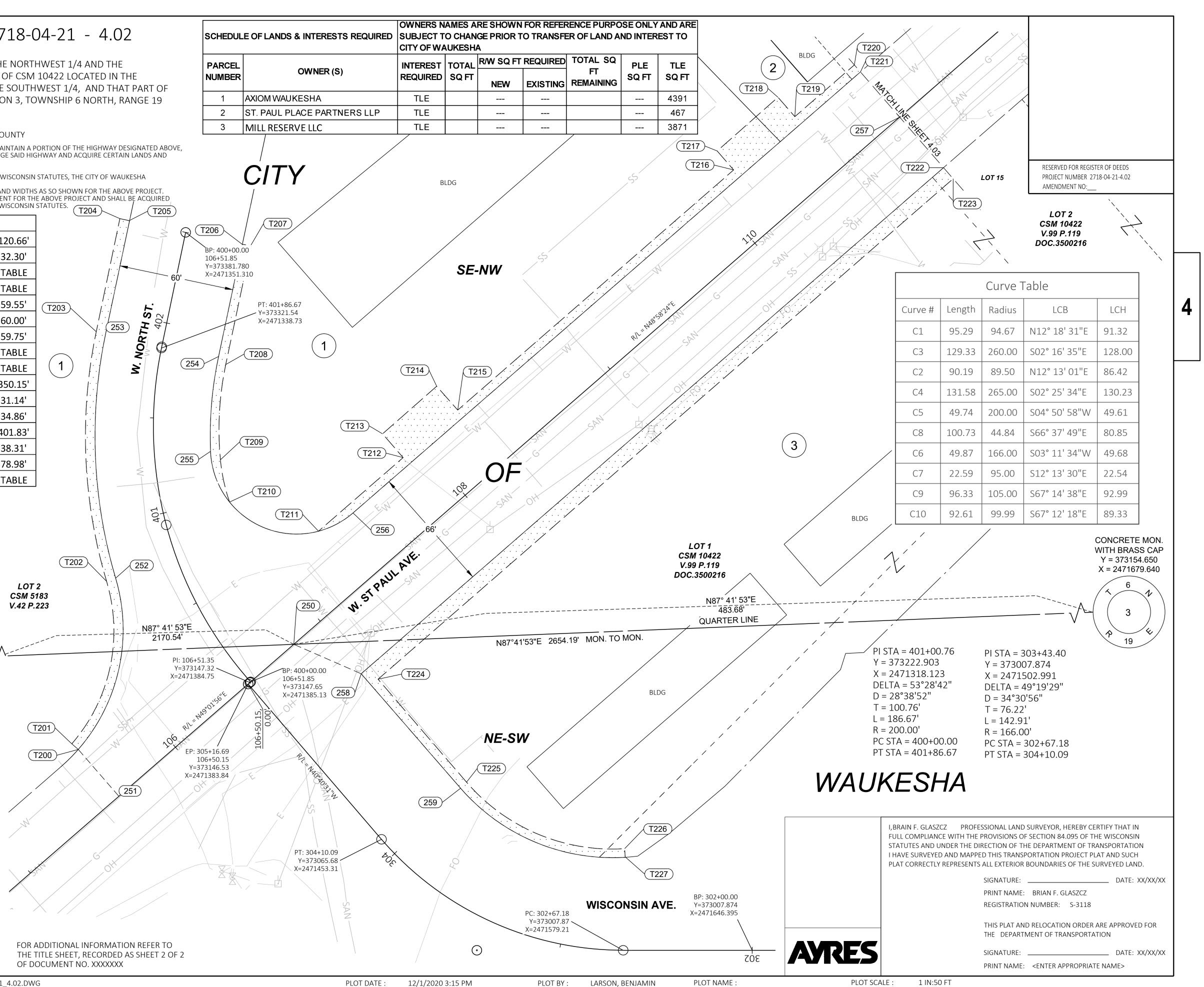
TO EFFECT THIS CHANGE, PURSUANT TO AUTHORITY GRANTED UNDER SECTION 84.02 (3), 84.09, AND 84.30, WISCONSIN STATUTES, THE CITY OF WAUKESHA HEREBY ORDERS THAT:

1. THAT PORTION OF SAID HIGHWAY AS SHOWN ON THIS PLAT IS LAID OUT AND ESTABLISHED TO THE LINES AND WIDTHS AS SO SHOWN FOR THE ABOVE PROJECT 2. THE LANDS OR INTERESTS OR RIGHTS IN LANDS AS SHOWN ON THIS PLAT ARE REQUIRED BY THE DEPARTMENT FOR THE ABOVE PROJECT AND SHALL BE ACQUIRED IN THE NAME OF THE STATE OF WISCONSIN, PURSUANT TO THE PROVISIONS OF SECTION 84.09 (1) OR (2), WISCONSIN STATUTES.

		E OF THE STATE OF WISC	CONSIN, FONSOAN
	Point	Station	Offset
	200	105+61.04	-32.30'
	201	105+60.42	-36.78'
	202	400+76.39	-38.32'
	203	401+88.06	-35.00'
A	204	402+48.22	-35.00'
4	205	402+48.20	-30.00'
	206	402+48.22	30.00'
	207	402+48.22	34.50'
	208	401+84.80	34.49'
	209	401+24.63	34.01'
	210	400+97.40	34.94'
	211	107+30.07	-36.00'
	212	107+88.50	-36.00'
	213	107+88.53	-52.36'
	214	108+26.08	-52.54'
	215	108+26.18	-36.00'
	216	110+16.71	-36.00'
	217	110+16.71	-49.08'
	218	110+58.97	-49.41'
	219	110+58.97	-36.00'
	220	111+00.03	-36.00'
	221	111+00.03	-31.14'
	222	110+99.97	34.86'
	223	110+99.96	42.50'
	224	107+02.88	42.51'
	225	304+00.84	52.82'
	226	302+66.42	52.96'
	227	302+66.13	48.44'
	250	106+81.70	0.00'
	251	105+61.04	0.00'
	252	400+76.49	-33.40'
	253	401+88.66	-30.00'
	254	401+88.47	30.00'
	255	401+30.35	29.28'
	256	107+49.88	-31.37'
	257	111+00.00 106+98.13	0.00'
	258 259	304+00.66	34.60' 48.40'
	255		-10.40

COURSE TABLE			
250-251	S49° 01' 03"W	120.66'	
251-T200	N40° 58' 04"W	32.30'	
T200-252	SEE C1 IN CURV	'E TABLE	
252-253	SEE C3 IN CURVE TABLE		
253-T205	N11° 47' 41"E	59.55'	
T205-T206	S78° 12' 58"E	60.00'	
T206-254	S11° 47' 43"W	59.75'	
254-255	SEE C5 IN CURVE TABLE		
255-256	SEE C8 IN CURVE TABLE		
256-T221	N49° 00' 39"E	350.15'	
T221-257	S40° 58' 17"E	31.14'	
257-T222	S40° 58' 17"E	34.86'	
T222-258	S49° 00' 35"W	401.83'	
258-250	N66° 26' 06"W	38.31'	
258-259	S40° 57' 00"E	78.98'	
259-T227	SEE C9 IN CURV	'E TABLE	





SCALE: 1"=50'

### NOTES:

POSITIONS SHOWN ON THIS PLAT ARE WISCONSIN STATE PLANE COORDINATES, SOUTH ZONE NAD27, IN U.S. SURVEY FEET. VALUES ARE GROUND COORDINATES, GROUND BEARINGS, AND GROUND DISTANCES.

ALL NEW RIGHT-OF-WAY MONUMENTS WILL BE TYPE 2 (TYPICALLY <sup>3</sup>/<sub>4</sub>" X 24" IRON REBARS), UNLESS OTHERWISE NOTED, AND WILL BE PLACED PRIOR TO THE COMPLETION OF THE PROJECT.

FOR THE LATEST ACCESS/DRIVEWAY INFORMATION, CONTACT THE PLANNING UNIT OF THE WISCONSIN DEPARTMENT OF TRANSPORTATION OFFICE IN WAUKESHA

FILE NAME : V:\SURVEY\WK\76-0146.00 CITY OF WAUKESHA\CADD\C3D\SHEETSPLAN\27180421\_4.02.DWG APPRAISAL PLAT DATE : \_

PLOT SCALE :

1 IN:50 FT

2718-04-21 - 4.02

## TRANSPORTATION PROJECT PLAT NO: 2718-04-21 - 4.03

THAT PART OF LOTS 6-15 OF BLOCK L OF NORTHWEST ADDITION TO PRAIRIEVILLE LOCATED IN THE SOUTHEAST 1/4 OF THE NORTHWEST 1/4 AND THE SOUTHWEST 1/4 OF THE NORTHEAST 1/4, AND LOTS 1 AND 2 OF CSM 10422 AND LOT 2 OF CSM 3708 LOCATED IN THE SOUTHEAST 1/4 OF THE NORTHWEST 1/4 AND THE SOUTHWEST 1/4 OF THE NORTHEAST 1/4, ALL IN SECTION 3, TOWNSHIP 6 NORTH, RANGE 19 EAST, CITY OF WAUKESHA, WAUKESHA COUNTY, WISCONSIN.

RELOCATION ORDER W. ST PAUL AVE., MOUNTAIN AVE. - MADISON ST. WAUKESHA COUNTY

TO PROPERLY ESTABLISH, LAY OUT, WIDEN, ENLARGE, EXTEND, CONSTRUCT, RECONSTRUCT, IMPROVE, OR MAINTAIN A PORTION OF THE HIGHWAY DESIGNATED ABOVE, THE STATE OF WISCONSIN DEPARTMENT OF TRANSPORTATION DEEMS IT NECESSARY TO RELOCATE OR CHANGE SAID HIGHWAY AND ACQUIRE CERTAIN LANDS AND INTERESTS OR RIGHTS IN LANDS FOR THE ABOVE PROJECT.

TO EFFECT THIS CHANGE, PURSUANT TO AUTHORITY GRANTED UNDER SECTION 84.02 (3), 84.09, AND 84.30, WISCONSIN STATUTES, THE CITY OF WAUKESHA HEREBY ORDERS THAT:

1. THAT PORTION OF SAID HIGHWAY AS SHOWN ON THIS PLAT IS LAID OUT AND ESTABLISHED TO THE LINES AND WIDTHS AS SO SHOWN FOR THE ABOVE PROJECT. 2. THE LANDS OR INTERESTS OR RIGHTS IN LANDS AS SHOWN ON THIS PLAT ARE REQUIRED BY THE DEPARTMENT FOR THE ABOVE PROJECT AND SHALL BE ACQUIRED IN THE NAME OF THE STATE OF WISCONSIN, PURSUANT TO THE PROVISIONS OF SECTION 84.09 (1) OR (2), WISCONSIN STATUTES.

Point	Station	Offset
300	113+27.47	0.00'
301	111+00.00	0.00'
302	111+00.03	-31.14'
303	113+39.17	-30.99'
304	113+39.11	-32.03'
305	113+53.14	-32.50'
306	113+53.17	-34.12'
307	113+62.79	-43.30'
308	114+12.71	-39.15'
309	114+17.56	-34.19'
310	114+17.54	-32.48'
311	116+93.31	-32.50'
312	116+93.32	-29.77'
313	116+93.34	0.00'
314	116+93.36	30.23'
315	116+93.36	34.23'
316	115+37.75	34.38'
317	115+37.76	36.38'
318	110+99.97	34.86'
T350	111+00.03	-36.00'
T351	111+89.25	-36.00'
T352	111+89.25	-41.46'
T353	112+13.32	-41.38'
T354	112+13.31	-36.00'
T355	112+62.94	-36.00'
T356	112+62.94	-41.39'
T357	112+87.99	-41.45'
T358	112+87.99	-36.00'
T359	113+49.18	-36.50'
T360	113+57.55	-43.83'
T361	501+49.12	-30.00
T362	501+28.90	-24.86'
T363	116+93.37	48.18'
T364	115+37.77	48.34'
T365	115+37.76	43.74'
T366	110+99.96	42.50'

	COURSE TABLE	
300-301	S48° 58' 24"W	227.47'
301-302	N40° 58' 17"W	31.14'
302-303	N49° 00' 39"E	239.13'
303-304	N43° 53' 21"W	1.05'
304-305	N46° 54' 39"E	13.36'
305-306	N41° 01' 36"W	1.62'
306-307	N04° 06' 44"E	13.29'
307-308	N52° 32' 21"E	50.09'
308-309	S86° 32' 31"E	6.94'
309-310	S41° 32' 31"E	1.70'
310-311	N49° 02' 38"E	276.50'
311-312	S40° 58' 17"E	2.73'
312-313	S40° 58' 17"E	29.77'
313-314	S40° 58' 17"E	30.23'
314-315	S40° 58' 17"E	4.00'
315-316	S49° 00' 39"W	155.61'
316-317	S40° 59' 21"E	2.00'
317-318	S49° 00' 39"W	437.72'
318-300	N40° 15' 46"E	230.16'

NORTHWEST ADDITION TO PRAIRIEVILLE

**BLÒÇK L** 

4

BLDG

2

LOT 15

T350

MALCH

(302)

(301

(318)

T366

STHEFT & OS

BLDG

LOT⁄14

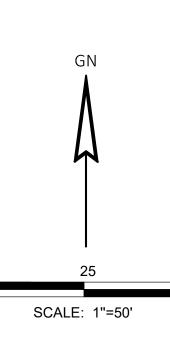
(T351)-

**(1**352

5

BLDG

、T353)



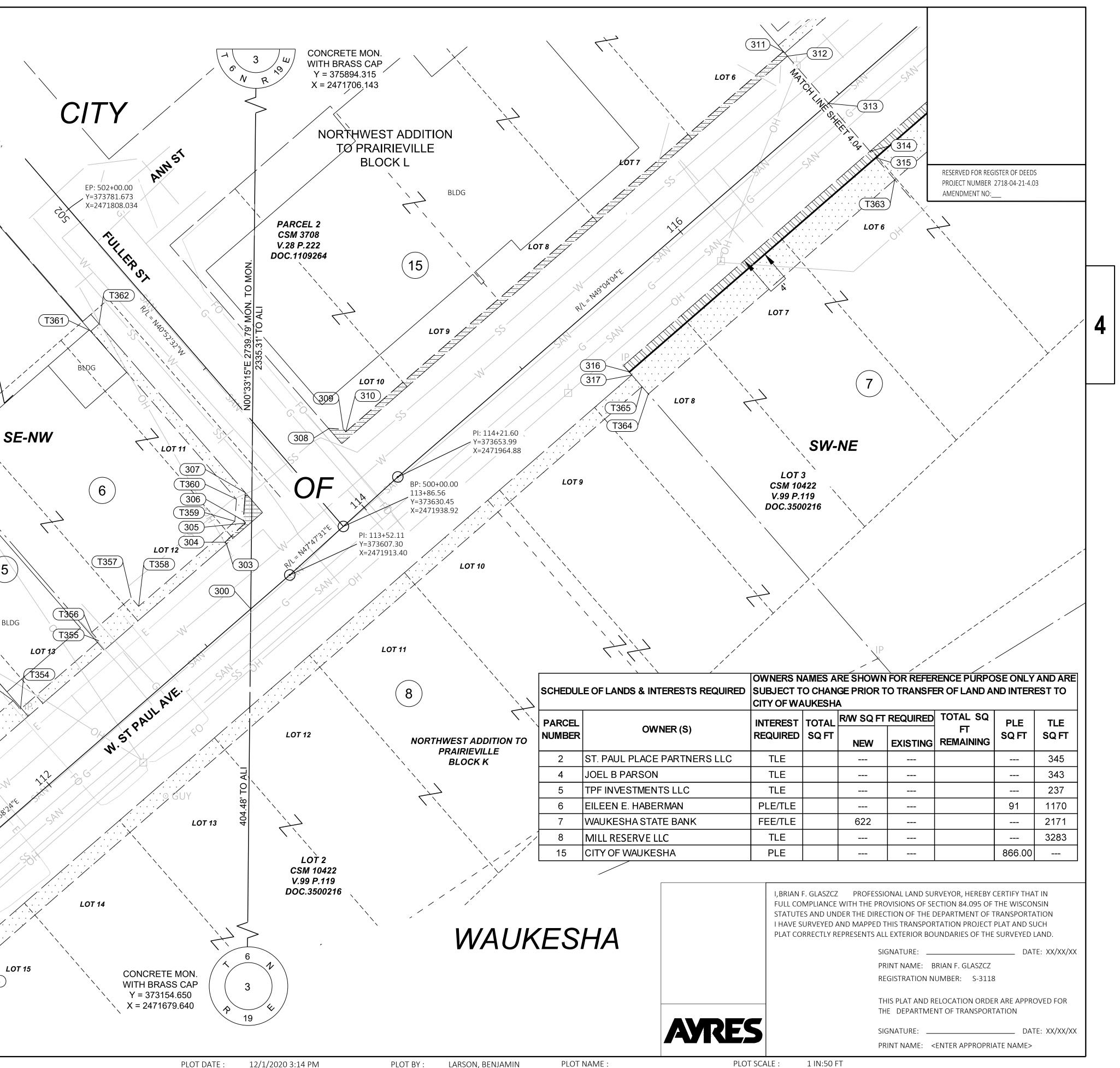
NOTES:

POSITIONS SHOWN ON THIS PLAT ARE WISCONSIN STATE PLANE COORDINATES, SOUTH ZONE NAD27, IN U.S. SURVEY FEET. VALUES ARE GROUND COORDINATES, GROUND BEARINGS, AND GROUND DISTANCES.

ALL NEW RIGHT-OF-WAY MONUMENTS WILL BE TYPE 2 (TYPICALLY 3/4" X 24" IRON REBARS), UNLESS OTHERWISE NOTED, AND WILL BE PLACED PRIOR TO THE COMPLETION OF THE PROJECT.

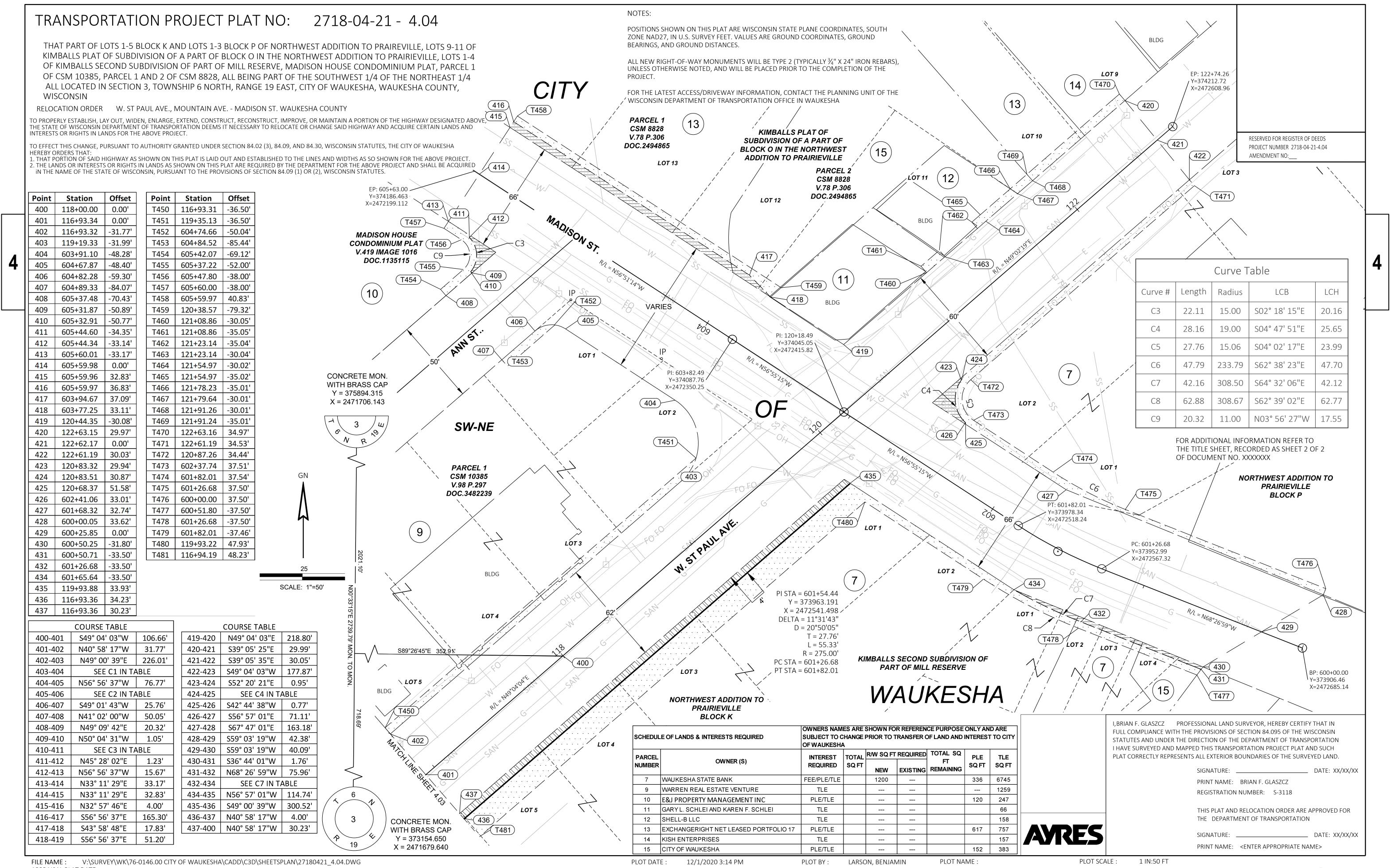
FOR THE LATEST ACCESS/DRIVEWAY INFORMATION, CONTACT THE PLANNING UNIT OF THE WISCONSIN DEPARTMENT OF TRANSPORTATION OFFICE IN WAUKESHA

FOR ADDITIONAL INFORMATION REFER TO THE TITLE SHEET, RECORDED AS SHEET 2 OF 2 OF DOCUMENT NO. XXXXXXX



ALL LOCATED IN SECTION 3, TOWNSHIP 6 NORTH, RANGE 19 EAST, CITY OF WAUKESHA, WAUKESHA COUNTY,

IN THE NAME OF THE STATE OF WISCONSIN, PURSUANT TO THE PROVISIONS OF SECTION 84.09 (1) OR (2), WISCONSIN STATUTES.



APPRAISAL PLAT DATE :