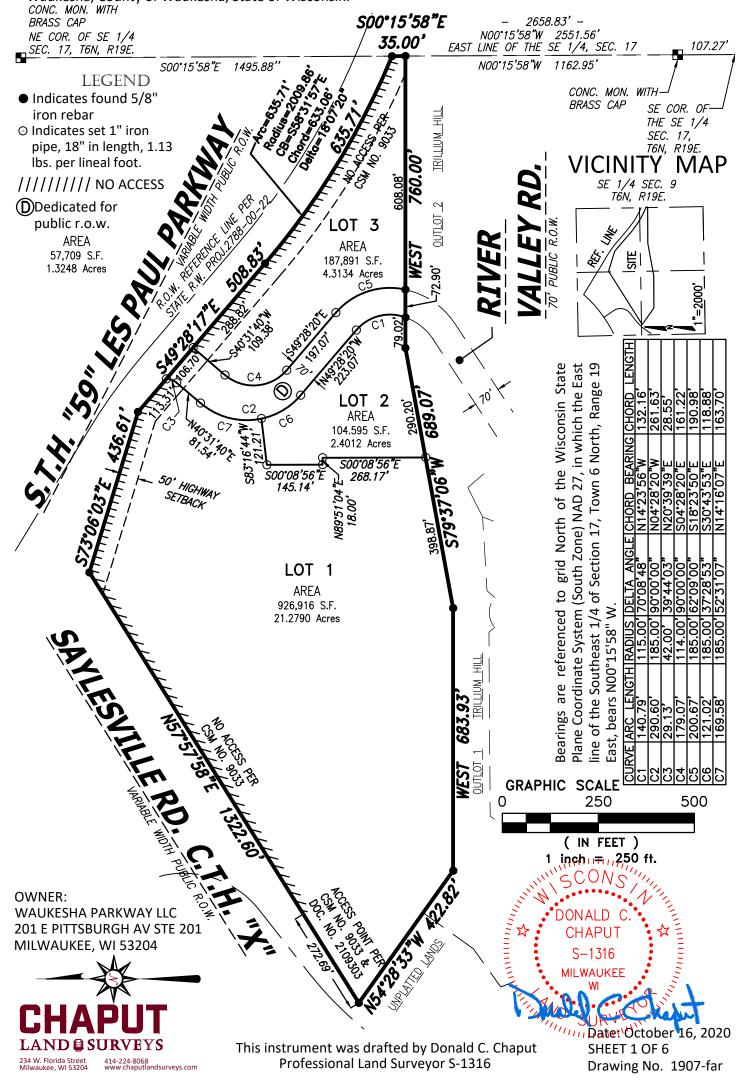
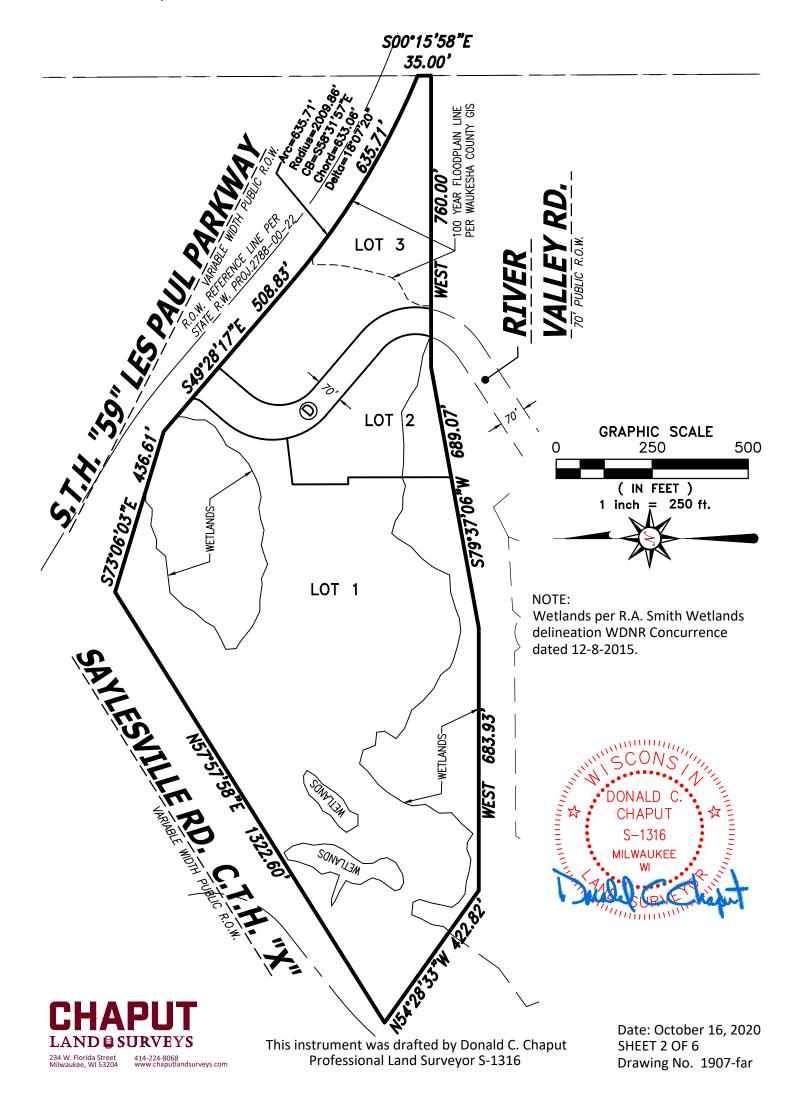
CERTIFIED SURVEY MAP NO._

A division of Parcel 1 of Certified Survey Map No. 9033, part of the Northeast 1/4, Northwest 1/4, Southeast 1/4 and the Southwest 1/4 of the Southeast 1/4 of Section 17, Township 6 North, Range 19 East, in the City of Waukesha, County of Waukesha, State of Wisconsin.



CERTIFIED SURVEY MAP NO._____

A division of Parcel 1 of Certified Survey Map No. 9033, part of the Northeast 1/4, Northwest 1/4, Southeast 1/4 and the Southwest 1/4 of the Southeast 1/4 of Section 17, Township 6 North, Range 19 East, in the City of Waukesha, County of Waukesha, State of Wisconsin.



CERTIFIED SURVEY MAP NO.

A division of Parcel 1 of Certified Survey Map No. 9033, part of the Northeast 1/4, Northwest 1/4, Southeast 1/4 and the Southwest 1/4 of the Southeast 1/4 of Section 17, Township 6 North, Range 19 East, in the City of Waukesha, County of Waukesha, State of Wisconsin.

SURVEYOR'S CERTIFICATE

STATE OF WISCONSIN} :SS MILWAUKEE COUNTY}

I, DONALD C. CHAPUT, Professional Land Surveyor, do hereby certify:

THAT I have surveyed, divided and mapped a division of Parcel 1 of Certified Survey Map No. 9033, part of the Northeast 1/4, Northwest 1/4, Southeast 1/4 and the Southwest 1/4 of the Southeast 1/4 of Section 17, Township 6 North, Range 19 East, in the City of Waukesha, County of Waukesha, State of Wisconsin.

Commencing at the Northeast corner of said Southeast 1/4 Section; thence South 00°15'58" East along the East line of said 1/4 Section 1495.88 feet to the point of beginning of lands described hereinafter; thence West along the North line of Outlot 2 of Trillium Hill 760.00 feet to a point; thence South 79°37'06" West along the North line of Outlot 1 of Trillium Hill 689.07 feet to a point; thence West along said North line 683.93 feet to a point; thence North 54°28'33" West along said North line 422.82 feet to a point on the East line of SAYLESVILLE RD. C.T.H. "X" thence North 57°57'58" East along said East line 1322.60 feet to a point on the South line of S.T.H. "59" LES PAUL PARKWAY; thence South 73°06'03" East along said South line 436.61 feet to a point; thence South 49°28'17" East along said South line 508.83 feet to a point; thence Southeasterly 635.71 feet along said South line and arc of a curve, whose center lies to the North whose radius is 2009.86 feet, and whose chord bears South 58°31'57" East 633.06 feet to a point on said East Section line; thence South 00°15'58" East along said East line 35.00 feet to the point of beginning.

Said lands as described contains 1,277,111 square feet or 29.3184 Acres.

THAT I have made the survey, land division and map by the direction of Waukesha Parkway, LLC, owner.

THAT the map is a correct representation of all the exterior boundaries of the land surveyed and the land division thereof made.

THAT I have fully complied with the provisions of Chapter, 236 of the Wisconsin Statutes and the Land Division and Ordinances of the City of Waukesha in surveying dividing and mapping the same.

DONALD (CHAPUT

S-1316

MILWAUKEE

SURVE

October 16, 2020

DATE

DONALD C. CHAPUT

PROFESSIONAL LAND SURVEYOR S-1316



Date: October 16, 2020 SHEET 3 OF 6 Drawing No. 1907-far

CERTIFIED SURVEY MAP NO

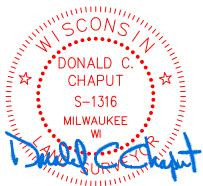
A division of Parcel 1 of Certified Survey Map No. 9033, part of the Northeast 1/4, Northwest 1/4, Southeast 1/4 and the Southwest 1/4 of the Southeast 1/4 of Section 17, Township 6 North, Range 19 East, in the City of Waukesha, County of Waukesha, State of Wisconsin.

CORPORATE OWNER'S CERTIFICATE

Waukesha Parkway, LLC, a Wisconsin limited liability company, as owner, hereby certifies that said limited liability company caused the land described on this Certified Survey Map to be surveyed, dedicated, divided and mapped as represented on this map in accordance with the requirements of the City of Waukesha.

Waukesha Parkway, LLC, as owner, does further certify that this map is required by S.236.20 or 236.12 to be submitted to the following for approval of objection: City of Waukesha.

	day of	
n the presence of:	Waukesha Parkway, LLC	
	Ву:	
(Witness)	•	
STATE OF MUSCONISM		
STATE OF WISCONSIN} :SS		
WAUKESHA COUNTY}		
•	2020	
Personally came before me this day of	, 2020,	
to me known as the person who executed the for		_
foregoing instrument as such officer as the deed of	or said limited liability comp	any, by its authority.
	Notary Public	
	State of Wisco	nsin
	My commissio	· <u> </u>
	My commission	n is permanent.





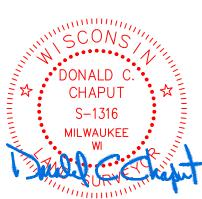
Date: October 16, 2020 SHEET 4 OF 6 Drawing No. 1907-far

CERTIFIED SURVEY MAP NO._____

A division of Parcel 1 of Certified Survey Map No. 9033, part of the Northeast 1/4, Northwest 1/4, Southeast 1/4 and the Southwest 1/4 of the Southeast 1/4 of Section 17, Township 6 North, Range 19 East, in the City of Waukesha, County of Waukesha, State of Wisconsin.

CONSENT OF CORPORATE MORTGAGEE

	he land described on th	ove described land, does hereby consent to the nis map and does hereby consent to the above
	Ву	Its
	Name:	
STATE OF } :SS COUNTY}	Title:	
Personally came before me this of foregoing instrument and acknowled of said corporation, by its authority.	dged that he executed	, 2020,, to me known as the person who executed the the foregoing instrument as such officer as the deed
		Notary Public State of Wisconsin My commission expires.
		My commission is permanent.





CERTIFIED	SLIRVEY	$M\Delta P MO$	
	JUIVEL	IVIAL IVO.	

A division of Parcel 1 of Certified Survey Map No. 9033, part of the Northeast 1/4, Northwest 1/4, Southeast 1/4 and the Southwest 1/4 of the Southeast 1/4 of Section 17, Township 6 North, Range 19 East, in the City of Waukesha, County of Waukesha, State of Wisconsin.

PLANNING COMMISSION CERTIFI	CATE OF APPROVAL
APPROVED by the Planning Commission of the City of Waukesh	na on this day of, 2020.
<u>-</u>	SHAWN N. REILLY, CHAIRPERSON
-	MARIA PANDAZI, SECRETARY
COMMON COUNCIL CERTIFIC	CATE OF APPROVAL
APPROVED by the Common Council of the City of Waukesha on, this day of, 2020.	
	GINA KOZLIK, CITY CLERK/tREASURER

SHAWN N. REILLY, MAYOR





Date: October 16, 2020 SHEET 6 OF 6 Drawing No. 1907-far